

AWM4
Australian Imperial Force unit war diaries,
1914-18 War

Infantry

Item number: 23/61/23 Part 2

Title: 44th Infantry Battalion

August 1918 Appendix



AWM4-23/61/23PART2

57

APPENDIX 16

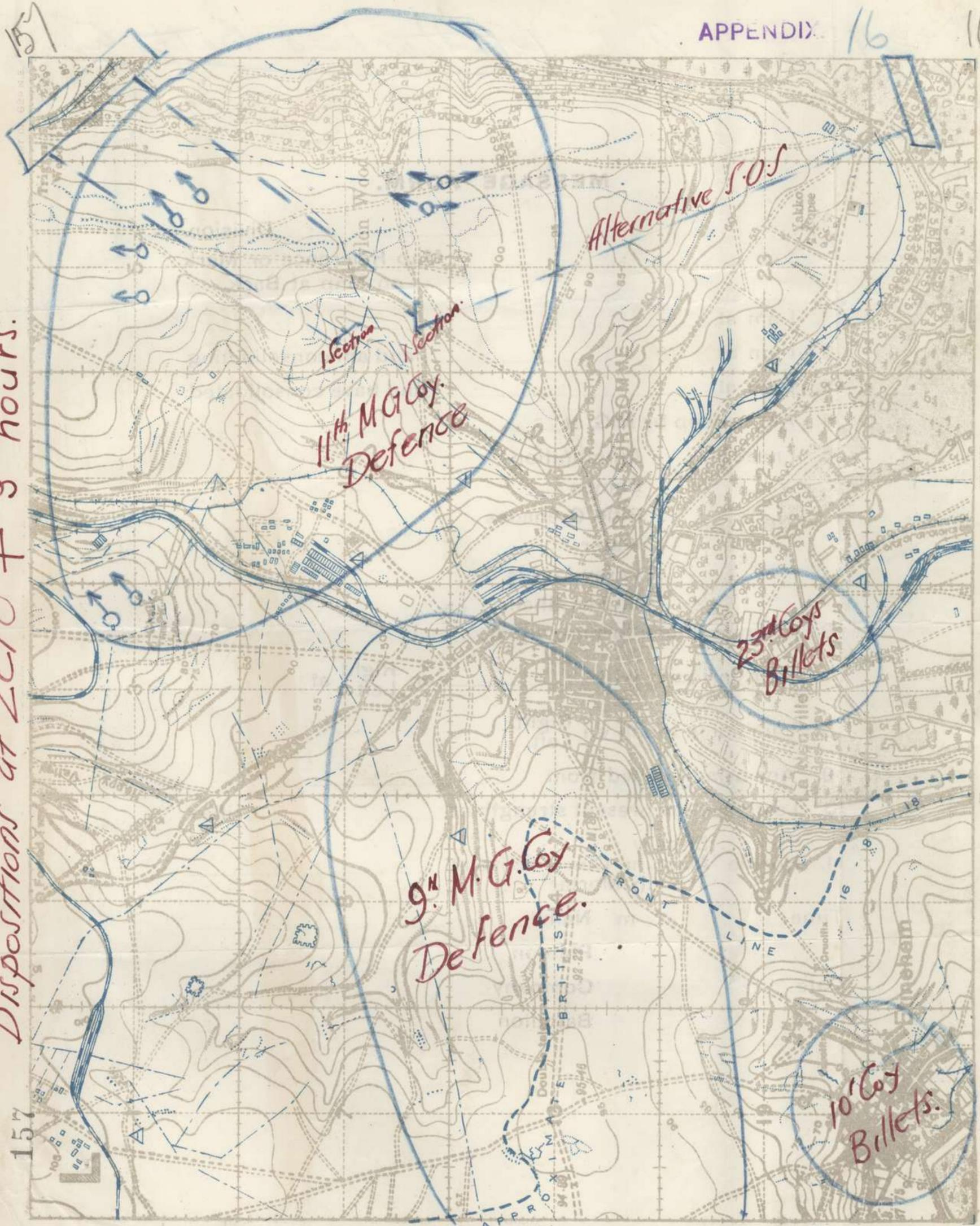
107

157

APPENDIX 16

107

Dispositions at Zero + 8 hours.



157

SCALE 1:40,000

11th Inf Bde (Attacking Ba)

MESSAGE FORM.

Divi
Map Reference or
on Map at Bac

- 1. I am at _____
- 2. I am at _____ and am consoli
- 3. I am at _____ and have conso
- 4. Am held up by M.G. at _____
- 5. I need:
 - Ammunition
 - Bombs
 - Rifle Grenades
 - Water
 - Verrey Lights
 - Stokes Shells

- 6. Counter-attack forming up at _____
- 7. I am in touch with _____ on Right
Left at _____
- 8. I am not in touch on Right.
Left.
- 9. Am being shelled from _____
- 10. I estimate my present strength at _____

11. Hostile Battery
Machine Gun
Trench Mortar active at _____

Time _____ m. Name _____

Platoon _____

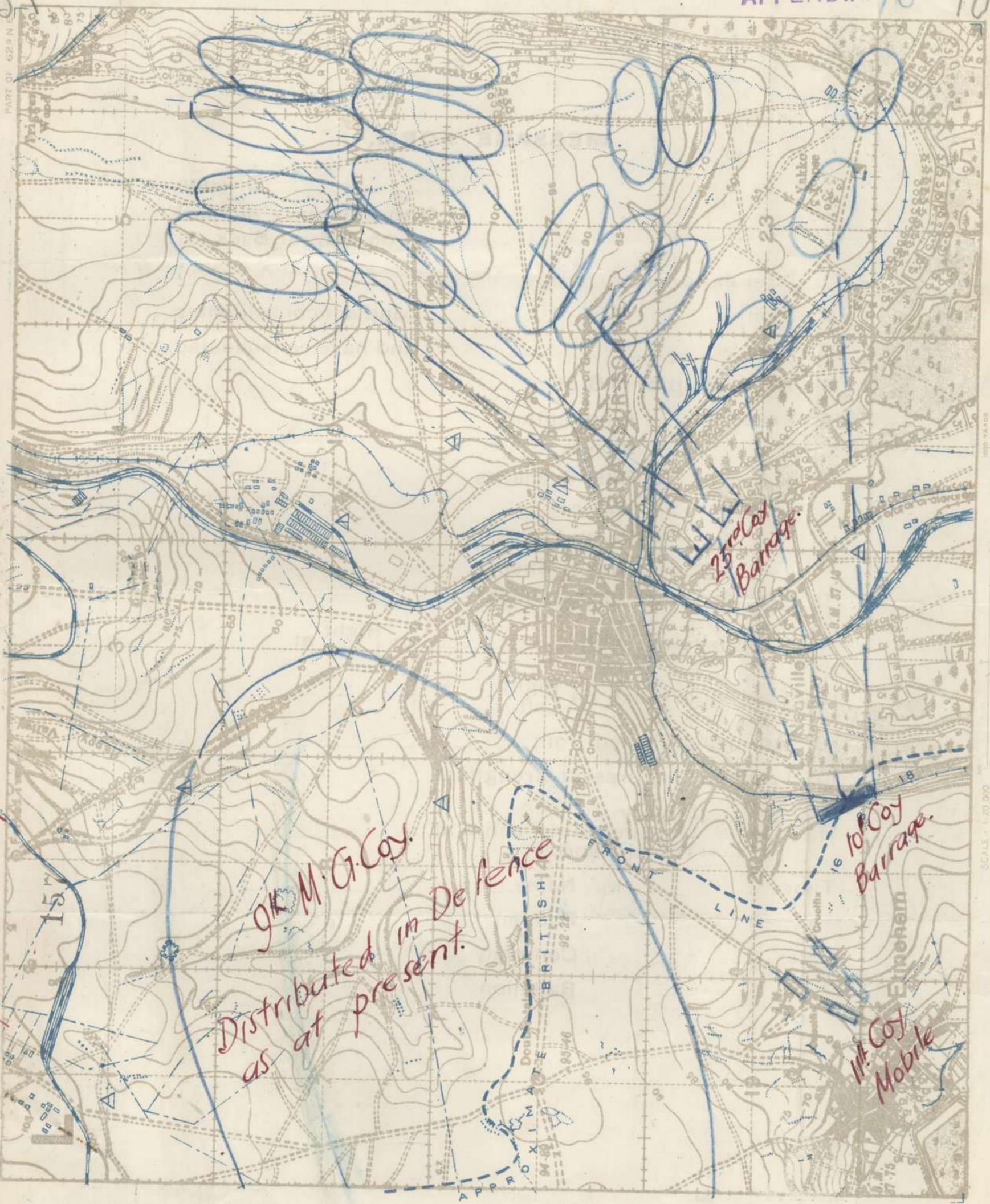
Date _____ Company _____

Battalion _____

157

157

Proposed Dispositions and Tasks at ZERO.




*9th M. G. Coy.
Distributed in Defence
as at present.*

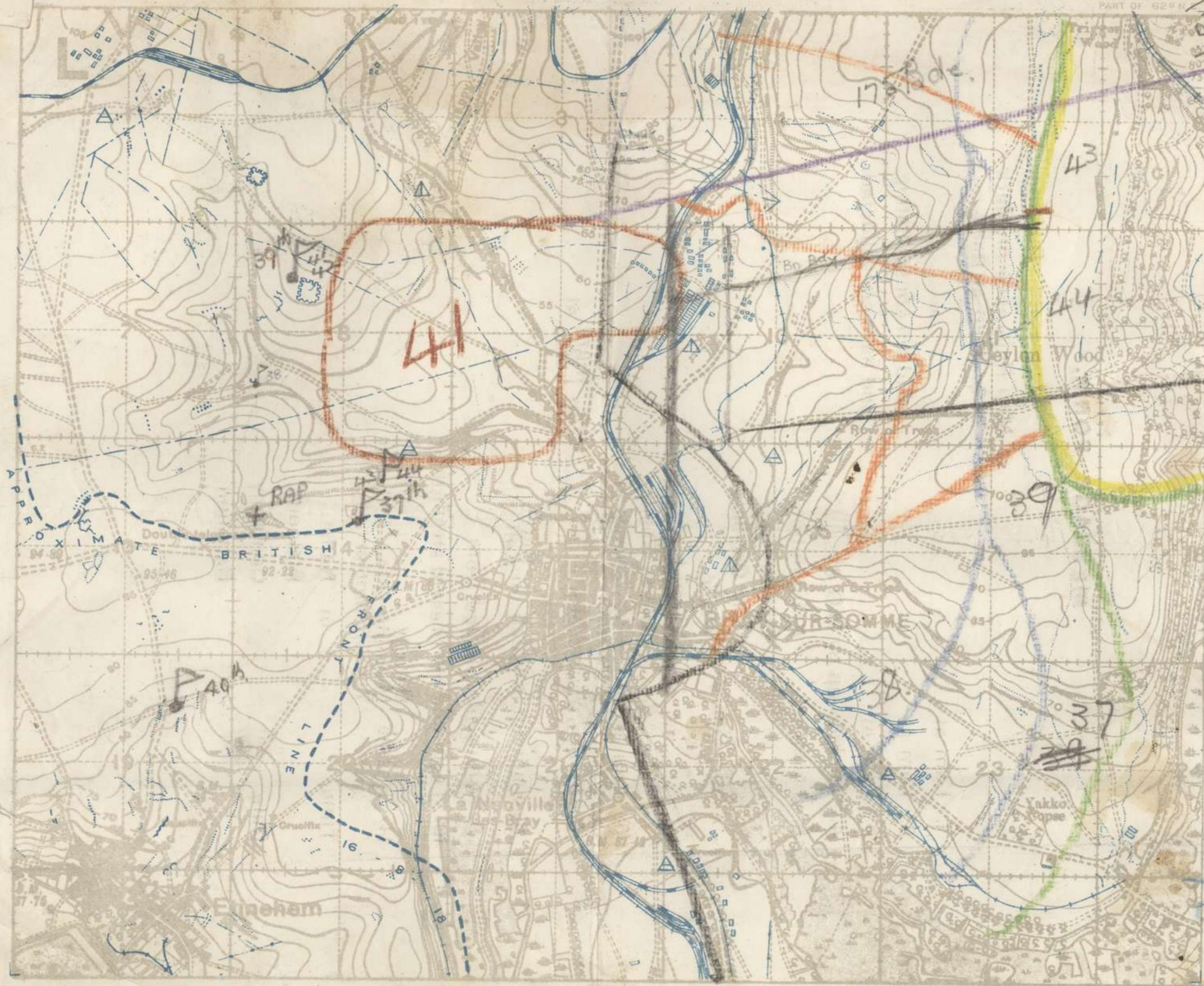
*25th Coy
Barrage.*

*10th Coy
Barrage.*

*11th Coy
Mobile*

SCALE - 1:20,000





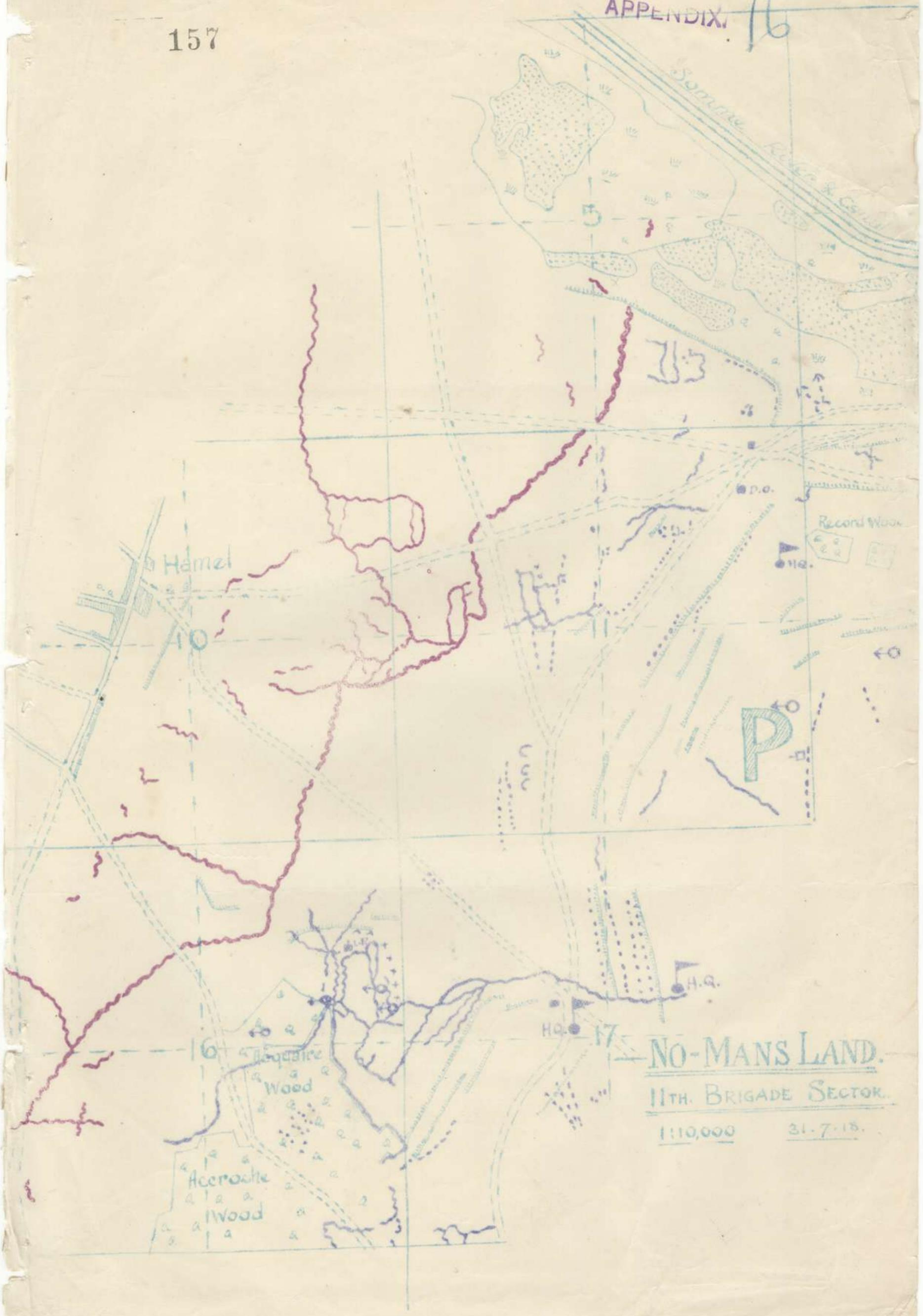
APPENDIX, 110.

157

APPENDIX

110

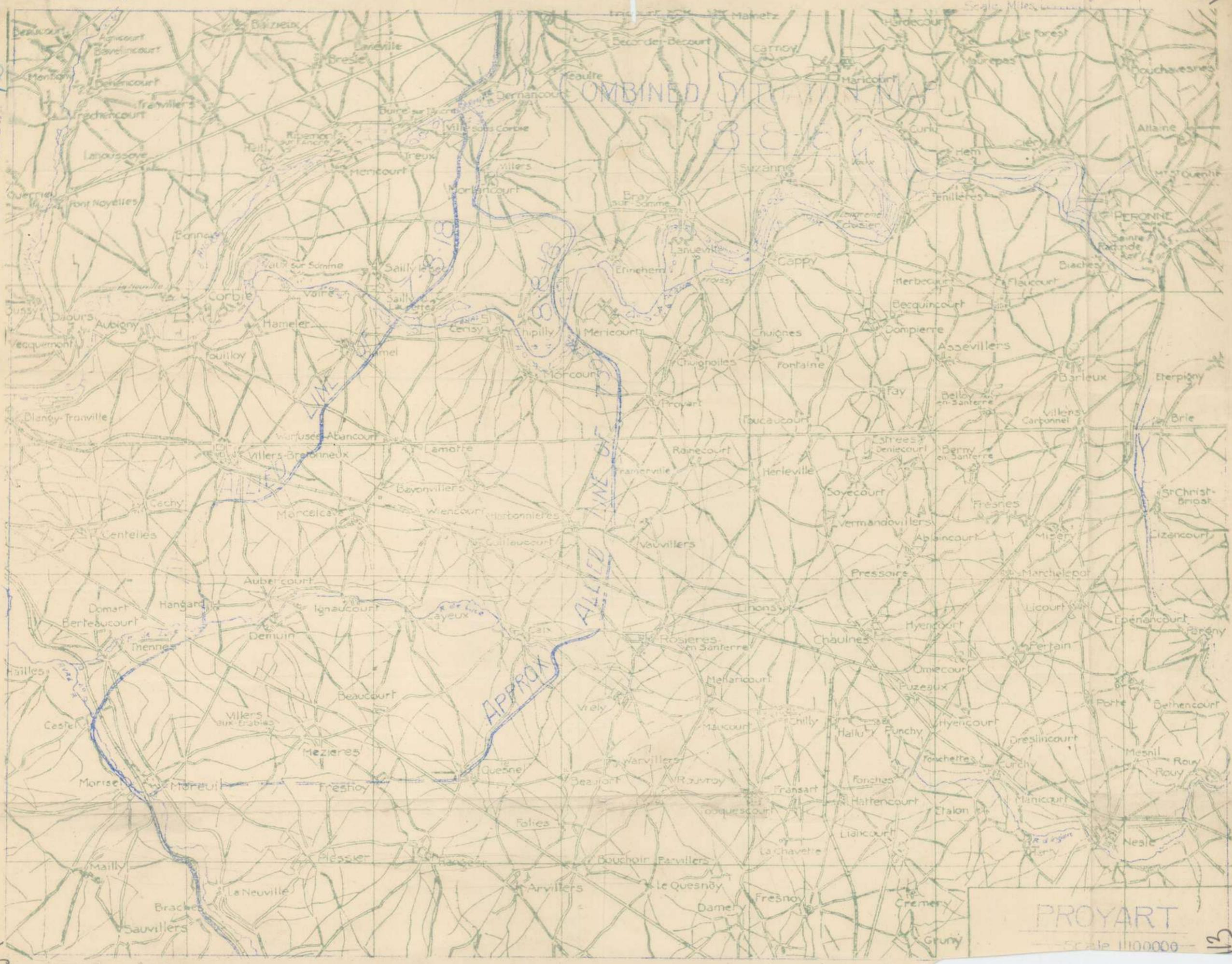
APPENDIX 16



NO-MANS LAND.
 11TH BRIGADE SECTOR.
 1:10,000 31-7-18.

APPENDIX 16 112

151



151

113

SITUATION MAP

6 p.m. 29-7-18

DATES SHOWN ARE THOSE OF LAST IDENTIFICATIONS

Legend

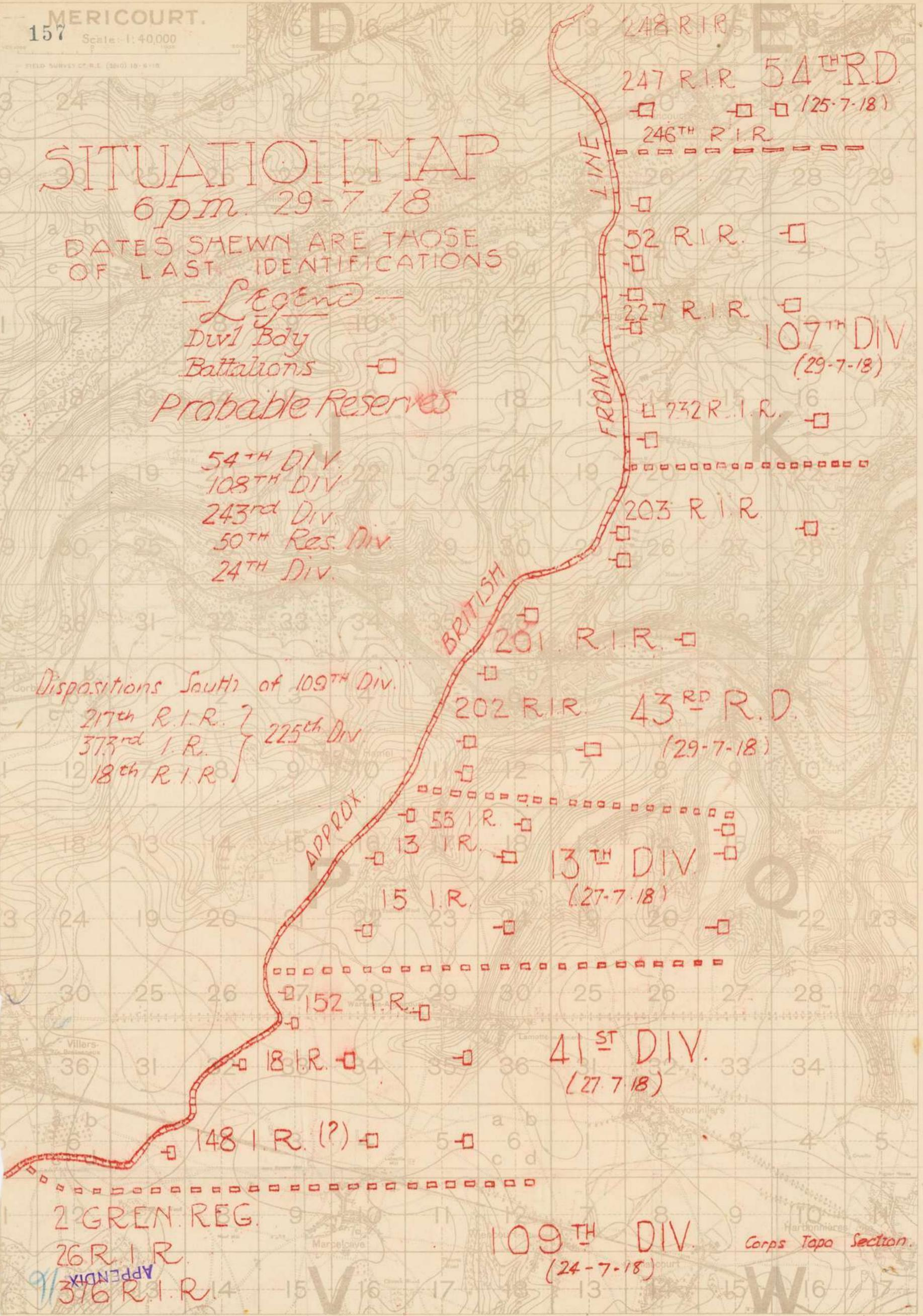
Divl Bdy
Battalions

Probable Reserves

- 54th DIV.
- 108th DIV.
- 243rd Div.
- 50th Res. Div.
- 24th Div.

Dispositions South of 109th Div.

- 217th R.I.R. } 225th Div
- 373rd I.R. }
- 1218th R.I.R. }



248 R.I.R.

247 R.I.R. 54th RD.

(25-7-18)

246th R.I.R.

52 R.I.R.

227 R.I.R.

107th DIV.
(29-7-18)

732 R.I.R.

203 R.I.R.

201 R.I.R.

BRITISH

202 R.I.R. 43rd R.D.

(29-7-18)

55 I.R.

13 I.R.

13th DIV.

(27-7-18)

15 I.R.

APPROX.

152 I.R.

41st DIV.

(27-7-18)

18 I.R.

148 I.R. (?)

2nd GREN. REG.

26 R.I.R.

109th DIV.

(24-7-18)

Corps Topo Section.

376 R.I.R.

APPENDIX

Disposition Map

Enemy

DATES NEW ARE TO BE
OF LAST IDENTIFICATION

Probable positions

- 1st Div
- 2nd Div
- 3rd Div
- 4th Div
- 5th Div
- 6th Div
- 7th Div
- 8th Div
- 9th Div
- 10th Div

Disposition South of New Div
1st Div
2nd Div
3rd Div
4th Div

VICTORIA
DIVISION

10th DIV

1st Div
2nd Div
3rd Div

107th DIV

502 RIR
43 RIR

501 RIR


18 RIR

18 RIR

18 RIR

18 RIR

18 RIR



115
16
APPENDIX

157

1:20,000

NOTE CHANGE OF COLOUR.
Enemy Trenches in Blue.
British Trenches in Red.

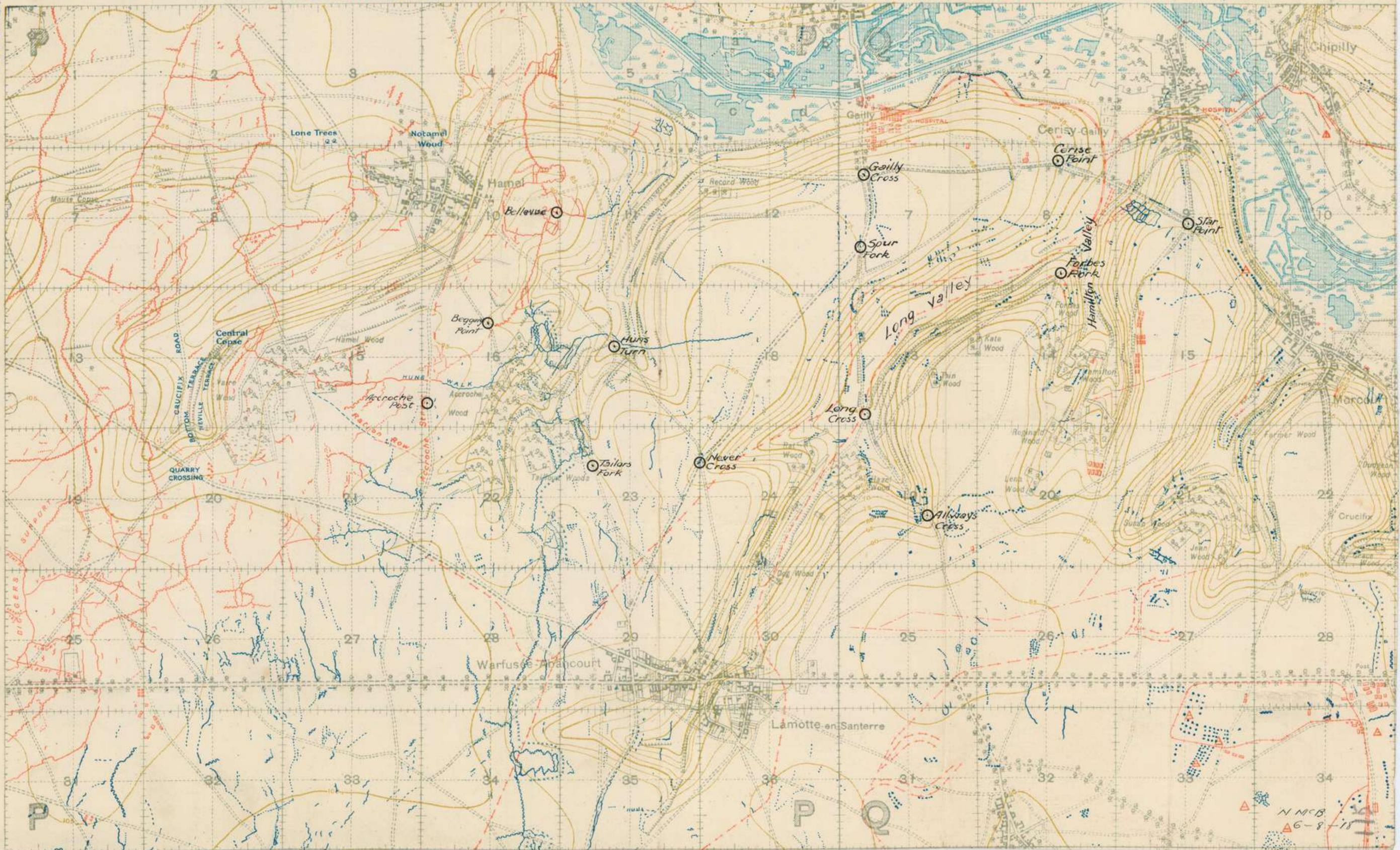
LOCALITY NAMES

TRENCHES CORRECTED FROM INFORMATION
RECEIVED UP TO 7-7-18.

SECRET.

FRANCE

7015
15



N 118
6-8-18

1: 20,000.

157

LEGEND

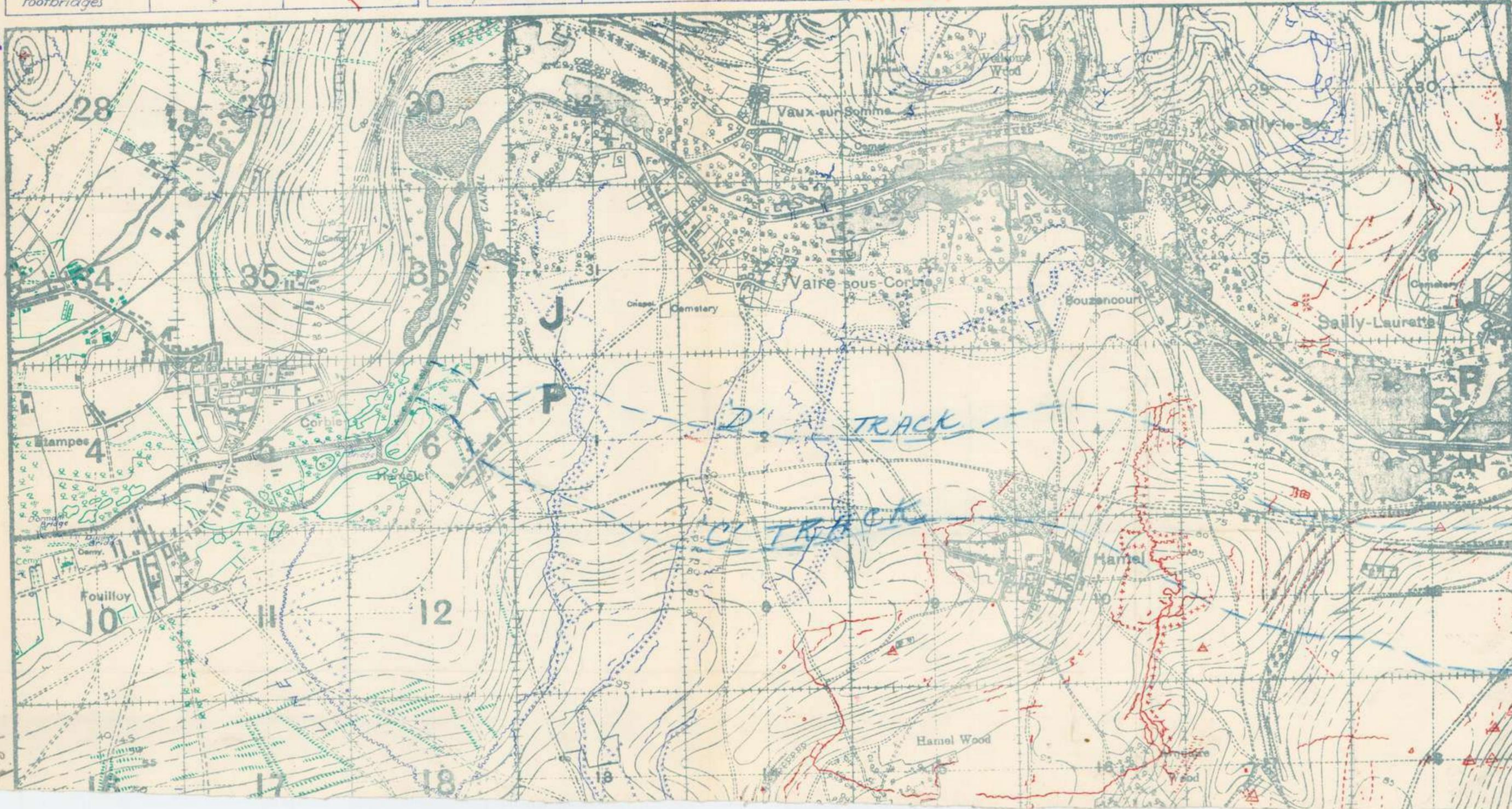
-VAUX-

CORRECTIONS TO GROUND DETAIL
SHOWN IN GREEN.

	BRITISH	ENEMY		BRITISH	ENEMY
Trenches			New Roads		
Rifle Pits			Light Railways		
Posts repaired but not verified by Air Photos			Broad Gauge		
Machine Guns			Trench Mortars		
Wire			Organised Shell Holes		
Bridges			A.A. Gun		
Footbridges			Dumps		
			Mustered Areas		
			Headquarters		

BRITISH TRENCHES corr. to 5.6.18
ENEMY " " " 4.6.18

SECRET
COPY No 85



116
AF 116

151

116

157

157

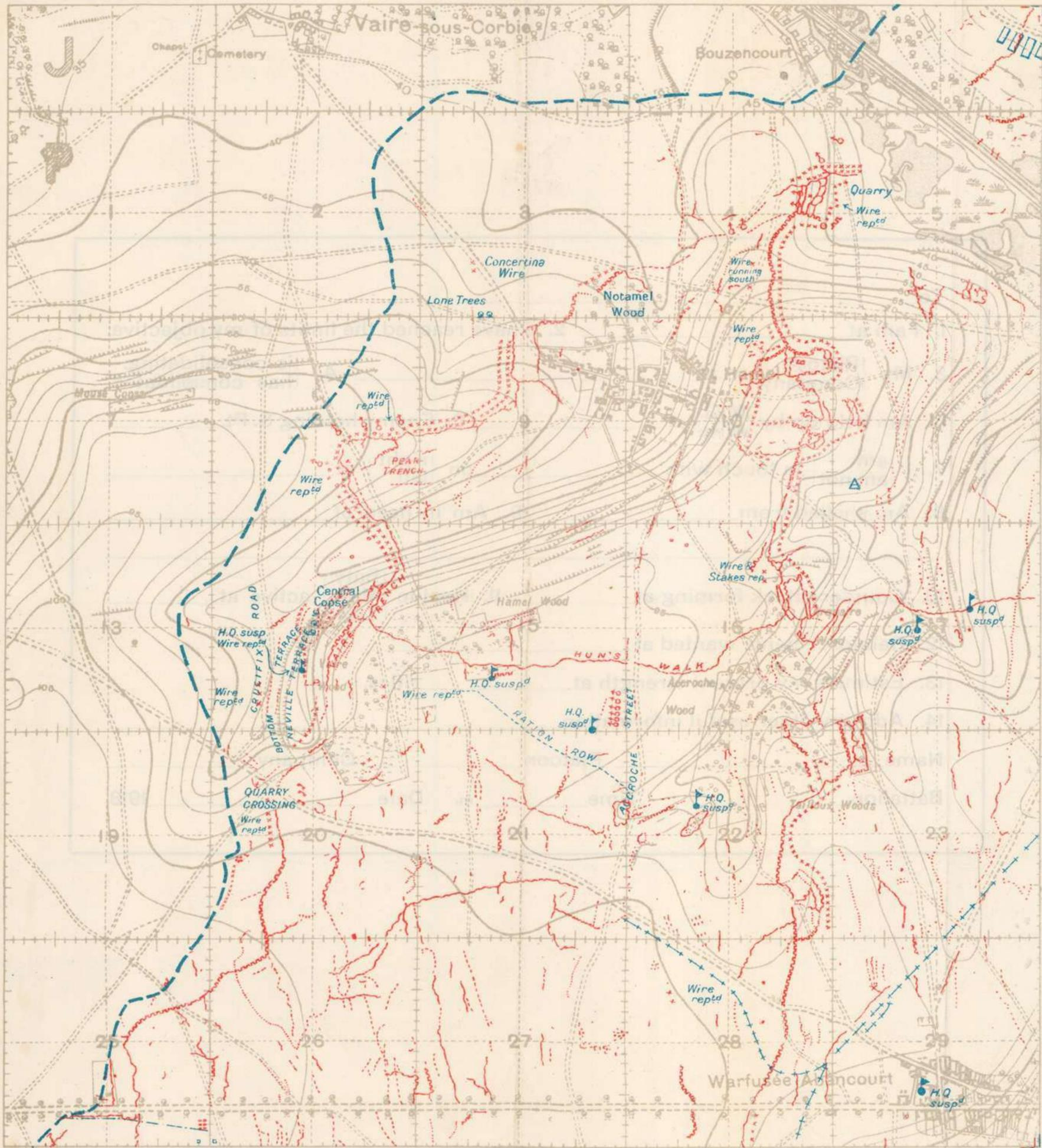
157

117

1:20,000

VAIRE WOOD.

Parts of 62° N.E. & 62° S.E.



FIELD SURVEY CO., R.E. (3904) 22-6-18

YARDS 1000

Scale: 1:20,000

1000 YARDS

Approximate British Front Line ——— 22-6-18

TRENCHES CORRECTED FROM INFORMATION RECEIVED UP TO 24-6-18.

To _____

1. I am at _____ 2. I have reached the limits of my _____

3. My { Platoon } is at _____ 4. { is conso }
 { Company } { is at } { has con }

5. Am held up by { M.G. } at _____ 6. Enemy holding S. Pt. _____

7. I { am } in touch with _____ on { right } at _____
 { am not } { left }

8. Am shelled from _____ 9. Am in need of _____

10. Counter-attack forming at _____ 11. Hostile { Baty. } active at _____
 { M.G. }
 { T.M. }

12. Reinforcements wanted at _____

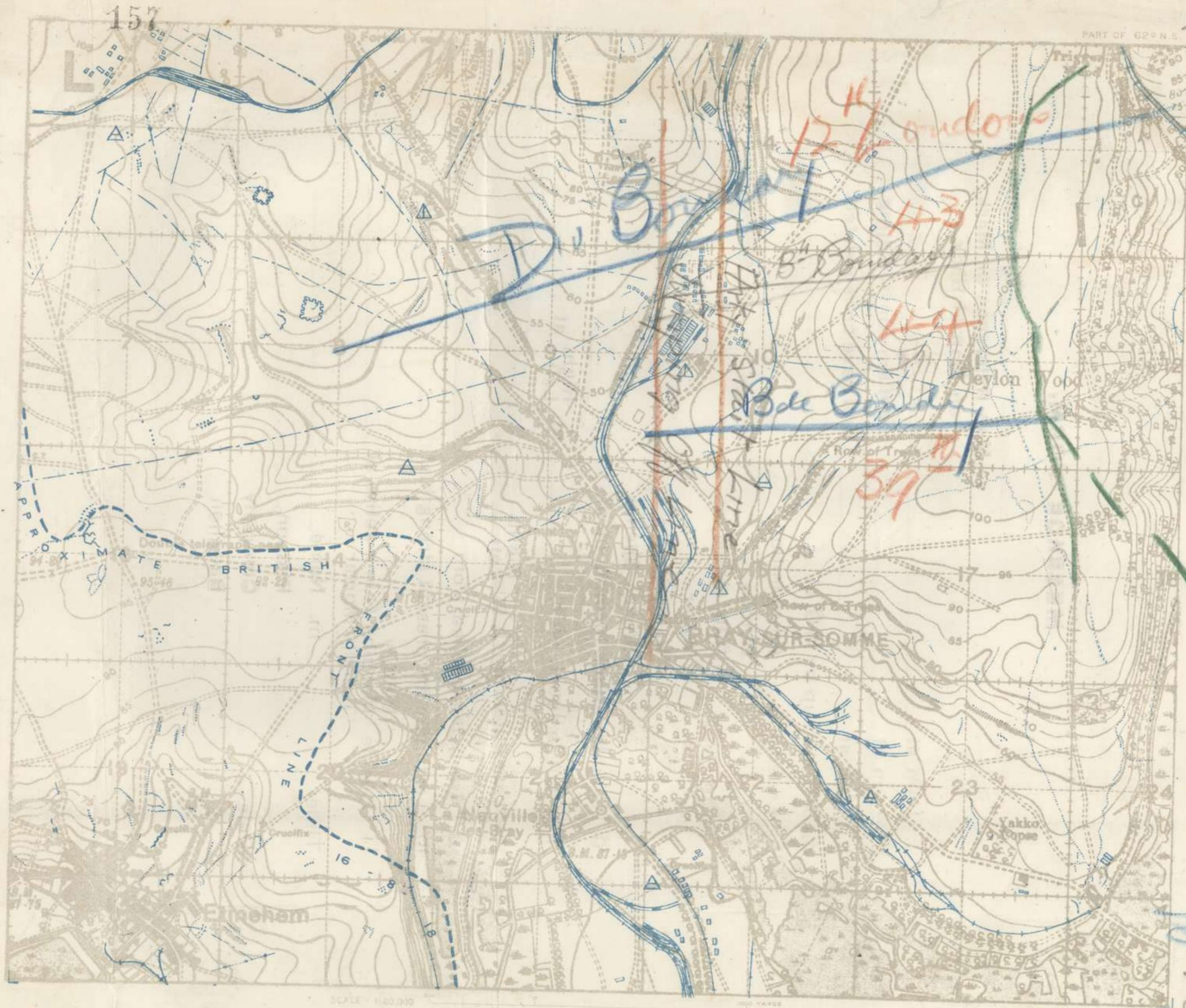
13. Estimate my present strength at _____ rifles.

14. Add any other useful information _____

Name _____ Platoon _____ Company _____

Battalion _____ Time _____ m. Date _____

157



157

APPENDIX 16 118

APPENDIX

118



157

ALPHABET

119

3B

1750

157


APPENDIX

120

: BRIDGE • REPORT • N° 3 •

157

Dismantled & Re-erected
in 6 days by 3rd Pnrs.
Opened 18-8-18.



Bridge at Q. 3. d 9055
near Chipilly

Sketch from
Downstream Side
10-8-18

Drawn by
H Coates 3rd Pnrs
Aug 1918

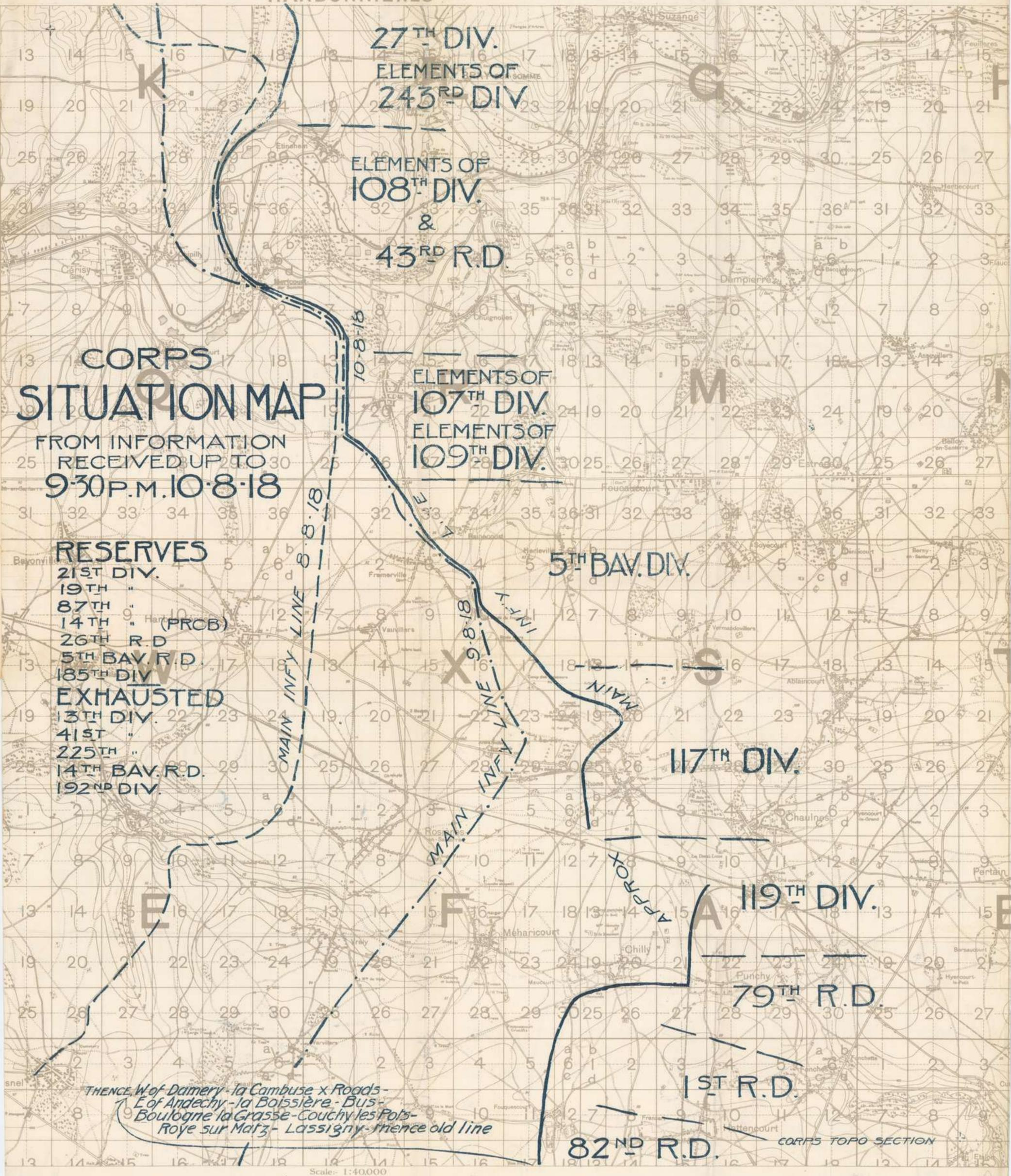
W. Sanday Lt. Col.
C.O. 3rd. Aust. Pioneer Bn. A.I.F.

APPENDIX

120

120

HARBONNIERES



CORPS SITUATION MAP

FROM INFORMATION RECEIVED UP TO 9:30 P.M. 10-8-18

RESERVES

- 21ST DIV.
- 19TH "
- 87TH "
- 14TH " (PRCB)
- 26TH R.D.
- 5TH BAV. R.D.
- 185TH DIV.
- EXHAUSTED**
- 13TH DIV.
- 41ST "
- 225TH "
- 14TH BAV. R.D.
- 192ND DIV.

27TH DIV.
ELEMENTS OF
243RD DIV.

ELEMENTS OF
108TH DIV.
&
43RD R.D.

ELEMENTS OF
107TH DIV.
ELEMENTS OF
109TH DIV.

5TH BAV. DIV.

117TH DIV.

119TH DIV.

79TH R.D.


1ST R.D.

82ND R.D.


THENCE W of Damery - la Cambuse x Roads -
E of Andechy - la Boissière - Bus -
Boulogne la Grasse - Couchy les Fols -
Roye sur Matz - Lassigny - thence old line

Scale: 1:40,000

CORPS TOPO SECTION



HARBONNIERES



Scale: 1:40,000

62

APPENDIX.

16 1919

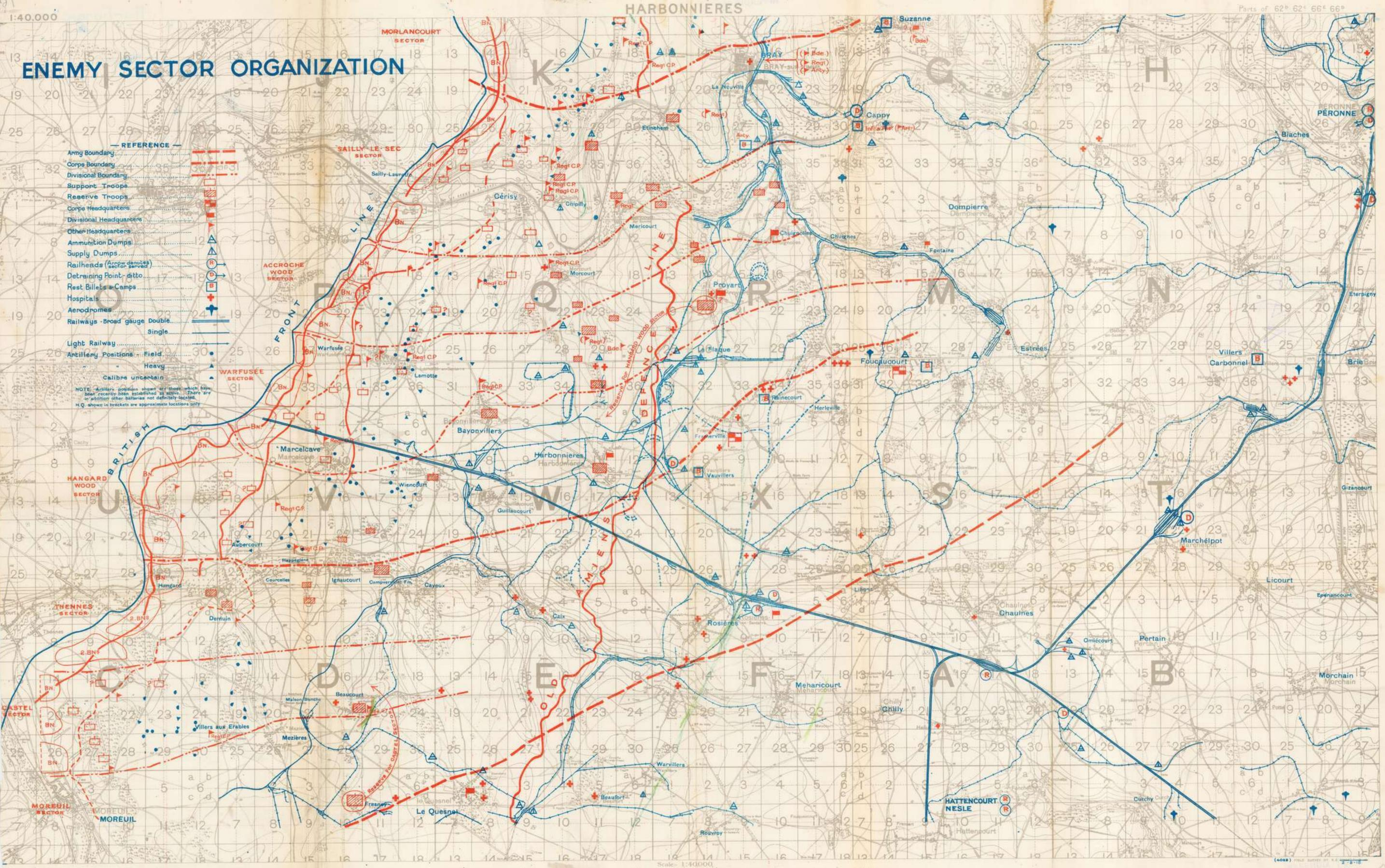
11th A. I. Bde


CO

ENEMY SECTOR ORGANIZATION

- REFERENCE**
- Army Boundary
 - Corps Boundary
 - Divisional Boundary
 - Support Troops
 - Reserve Troops
 - Corps Headquarters
 - Divisional Headquarters
 - Other Headquarters
 - Ammunition Dumps
 - Supply Dumps
 - Railheads (Arrow denotes direction of service)
 - Detraining Point - ditto
 - Rest Biliets & Camps
 - Hospitals
 - Aerodromes
 - Railways - Broad gauge Double
 - Light Railway
 - Artillery Positions - Field
 - Heavy
 - Calibre uncertain

NOTE: Artillery positions shown are those which have been recently been established as active. There are in addition other batteries not definitely located. H.Q. shown in brackets are approximate locations only.





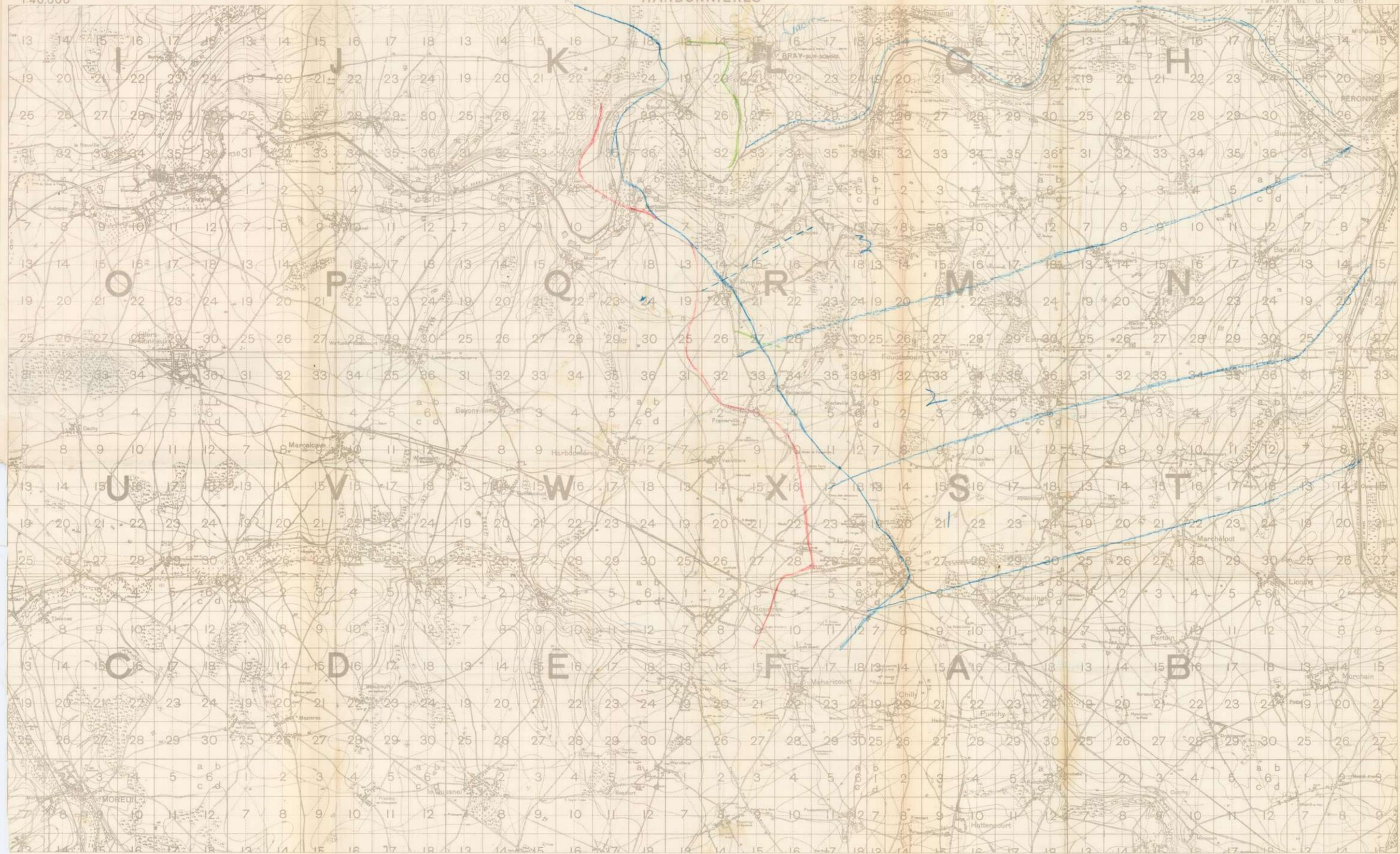
44 BM

8th 9/10th 10th

HARBONNIERES

Parts of 62° 62° 66' 66°

1:40,000



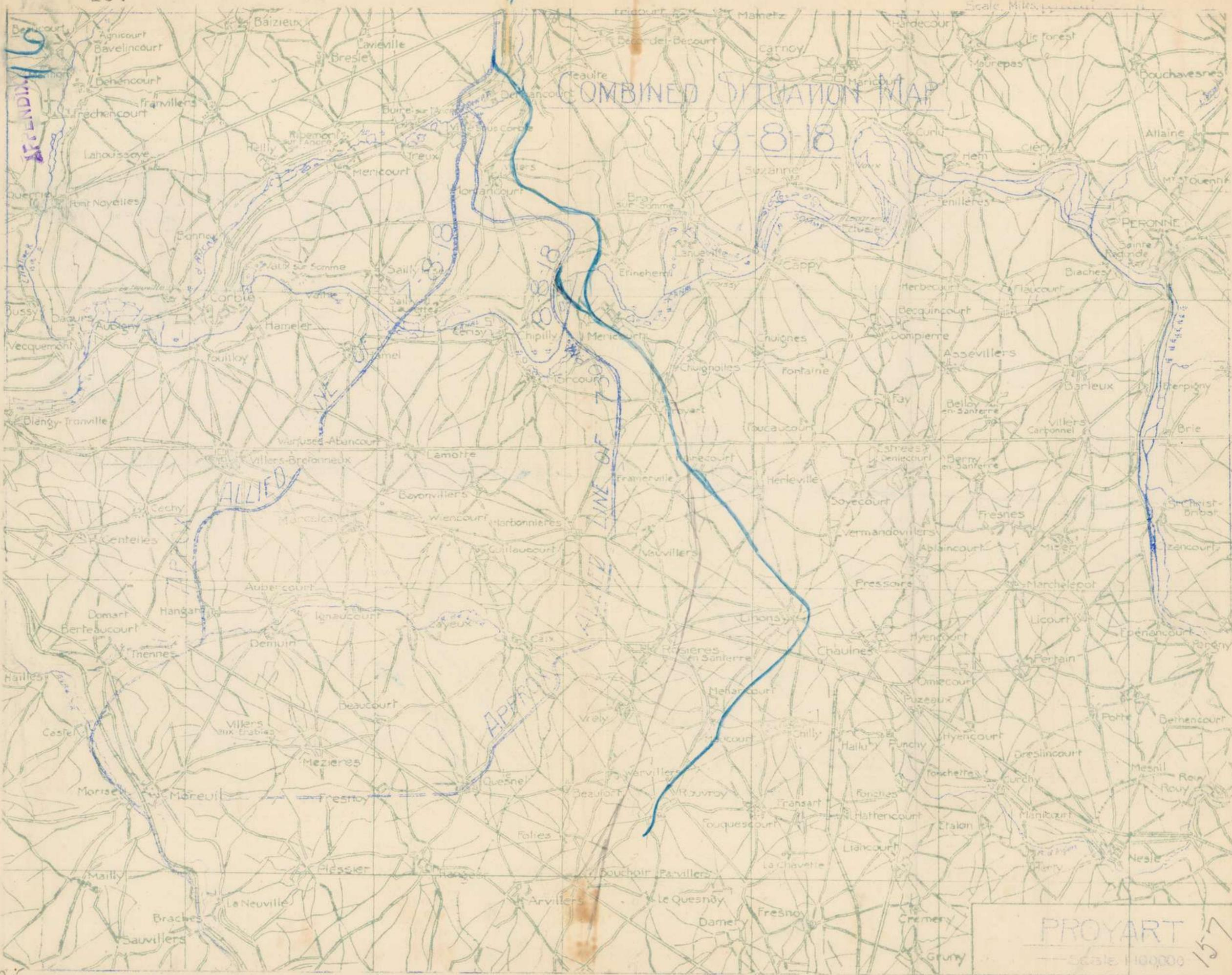
Scale: 1:40000

Harbonnieres

9/10th

COMBINED SITUATION MAP

8-8-18



PROYART
 Scale 1:100,000

125
 PARTS 3000 SECTION

Situation

$\frac{1}{100\ 000}$

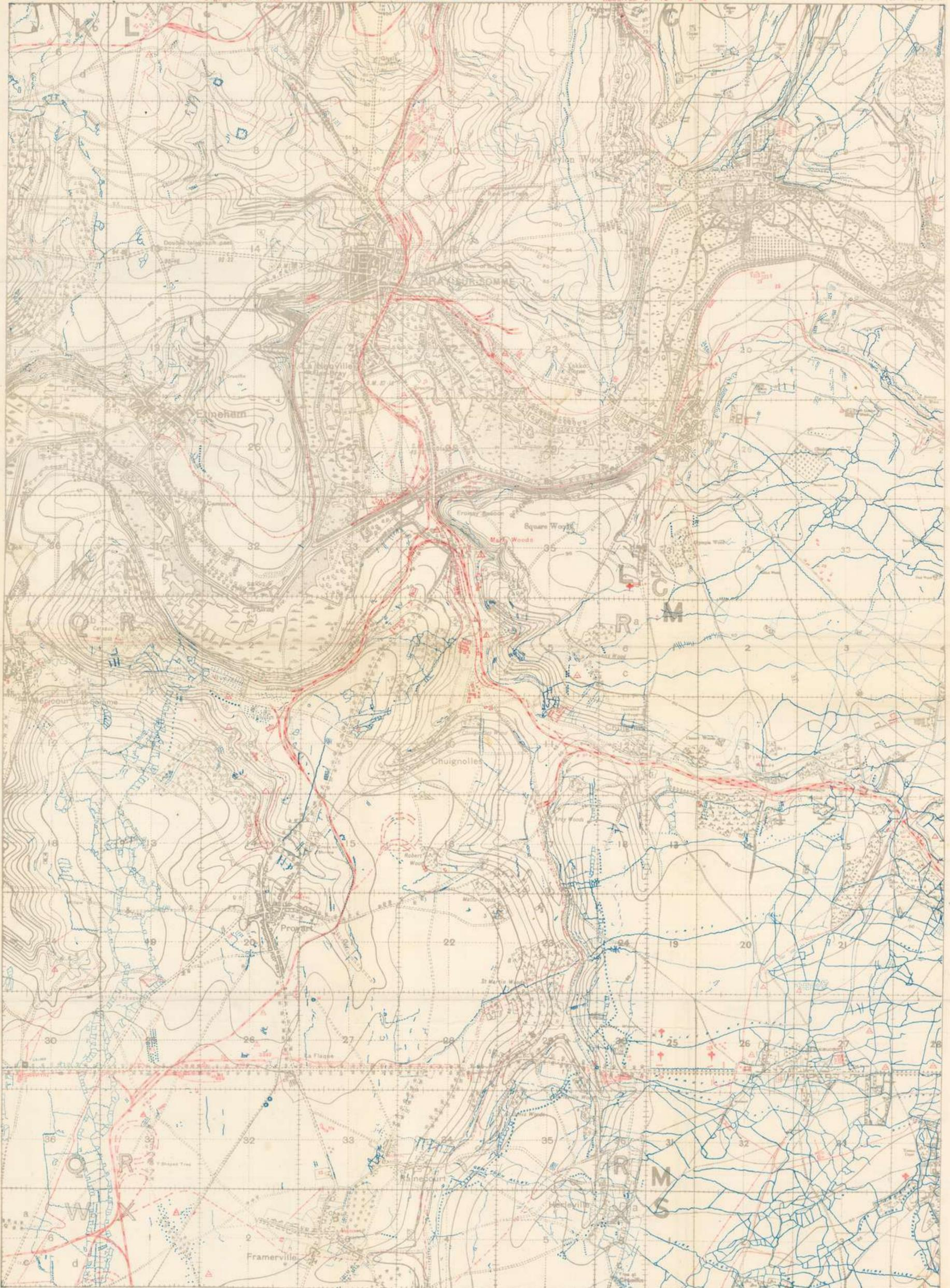
NOTE CHANGE OF COLOUR.
Enemy Trenches in Blue.
Organisation in Red.

CHUIGNES

TRENCHES CORRECTED FROM INFORMATION
RECEIVED UP TO 11.8.18

Part of 1:20,000
62°N. E. 62° S. E.
62° W. 62° S. W.

1:20,000



10.2

SCALE - 1:20,000

FIELD SURVEY No. 11.8.18

CHUIGNES

APPENDIX 16

1:50,000

CHUIGNES

1:50,000

C.9.a.9.4. - G.3.Cent. - G.27.d.70. -
G.21.d.8.0. - G.15.d.2.0. - W. of Cambridge
Cape to A.2.Cent.

Thence

13TH DIV.
(25-8-18)

202 R.I.R.

203 R.I.R.

201 R.I.R.

87TH I.R.

80TH F.R.

81ST I.R.

232ND R.I.R.

227TH R.I.R.

52ND R.I.R.

65TH I.R.

28TH R.I.R.

161ST I.R.

7TH BAV. I.R.

19TH BAV. I.R.

21ST BAV. I.R.

94TH I.R.

95TH I.R.

96TH I.R.

BODY I.R.

1ST BAV J.R.

2ND J.R.

56TH R.I.R.

7TH R.I.R.

60TH I.R.

79TH R.D. (18-8-18)

Elements of
27TH Div. reinforcing

43RD R.D.
(25-8-18)

Elements 4TH Div. (25-8-18)

CORPS SITUATION MAP
FROM INFORMATION RECEIVED UP TO
7 P.M. 26TH AUG. 18
DATES OF LAST IDENTIFICATIONS SHOWN

21ST D.
(25-8-18)

REINFORCED
BY ELEMENTS OF 243RD D

107TH D.

(23-8-18)

185TH D.

(24-8-18)

5TH BAV. D

(24-8-18)

38TH D.

(20-8-18)

ALPINE CORPS
(20-8-18)

121ST D
(21-8-18)

RESERVES

58TH DIV.

19TH DIV.

26TH R.D.

EXHAUSTED

41ST DIV. (Elements in Line)

225TH DIV.

14TH BAV. DIV.

117TH DIV.

192ND DIV.

109TH DIV.

108TH DIV.

82ND R.D.

221ST DIV. Elements in Line reinforcing 79TH R.D.

119TH DIV.

243RD DIV. Elements in Line reinforcing 107TH DIV.

54TH R.D.

27TH DIV. Elements in Line

Scale: 1:40,000

CORPS TOPO SECT


FIELD SURVEY BY R.E. (1909) 31.7.18

APPENDIX 16
[Handwritten signature]

31. DIA
32. DIA
33. DIA
34. DIA
35. DIA
36. DIA
37. DIA
38. DIA
39. DIA
40. DIA
41. DIA
42. DIA
43. DIA
44. DIA
45. DIA
46. DIA
47. DIA
48. DIA
49. DIA
50. DIA

EXTRACTED

31. DIA
32. DIA
33. DIA
34. DIA
35. DIA
36. DIA
37. DIA
38. DIA
39. DIA
40. DIA
41. DIA
42. DIA
43. DIA
44. DIA
45. DIA
46. DIA
47. DIA
48. DIA
49. DIA
50. DIA



E

O

K

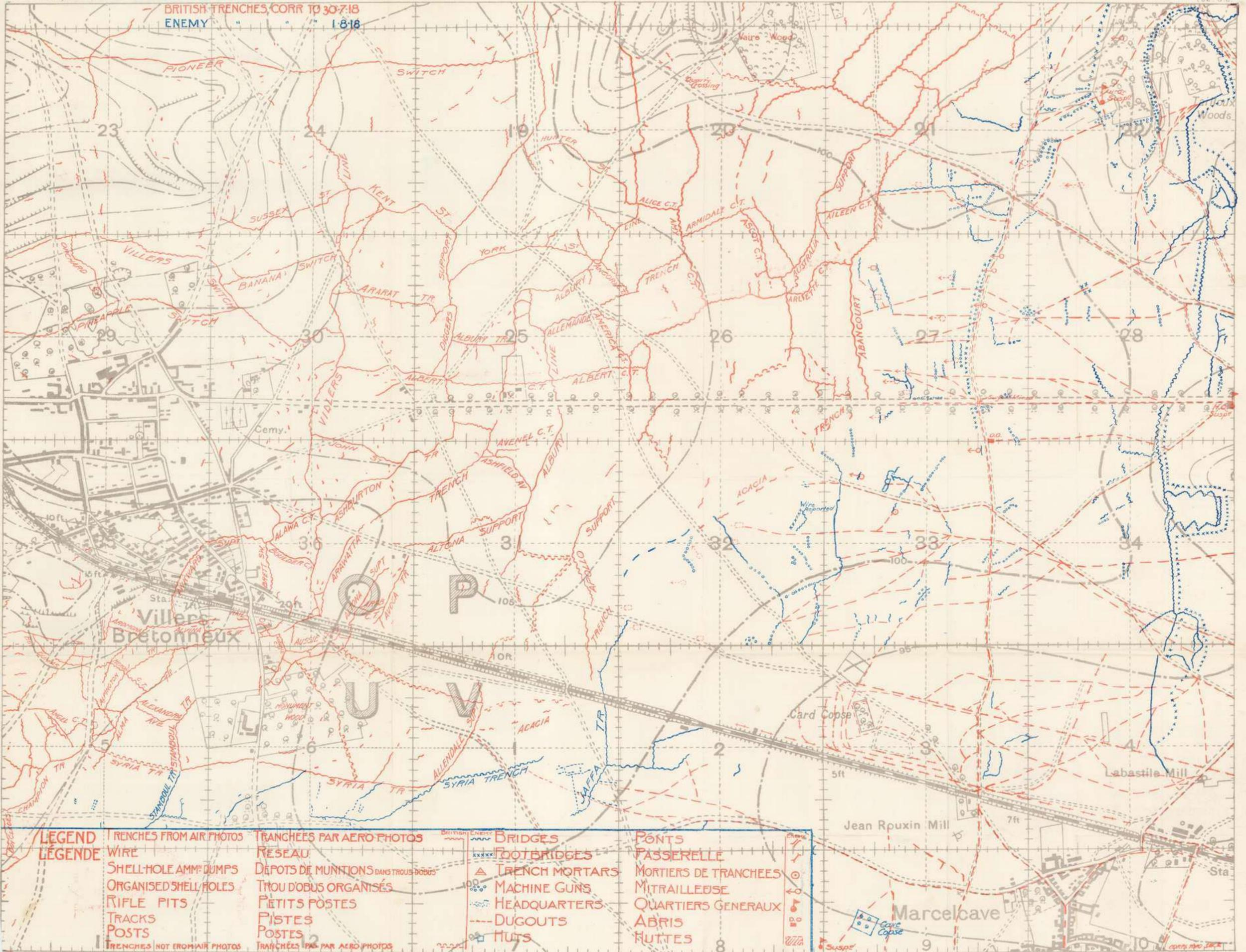
HYBONNIECS

1:10,000

ABANCOURT

Parts of 62° SW 62° SE

BRITISH TRENCHES, CORR TO 30-7-18
ENEMY 1-8-18



LEGEND LÉGENDE

TRENCHES FROM AIR PHOTOS
WIRE
SHELL-HOLE AMM. DUMPS
ORGANISED SHELL HOLES
RIFLE PITS
TRACKS
POSTS
TRENCHES NOT FROM AIR PHOTOS

TRANCHÉES PAR AÉRO-PHOTOS
RÉSEAU
DÉPÔTS DE MUNITIONS DANS TROUS-BOMBES
TROU D'OBUS ORGANISÉS
PETITS POSTES
PISTES
POSTES
TRANCHÉES PAS PAR AÉRO-PHOTOS

BRITISH
ENEMY
BRIDGES
FOOTBRIDGES
TRENCH MORTARS
MACHINE GUNS
HEADQUARTERS
DUGOUTS
HUTS


PONTS
PASSERELLE
MORTIERS DE TRANCHÉES
MITRAILLEUSE
QUARTIERS GÉNÉRAUX
ABRIS
HUTTES

Scale 1:10,000

Scale - 1:10,000

ABANCOURT

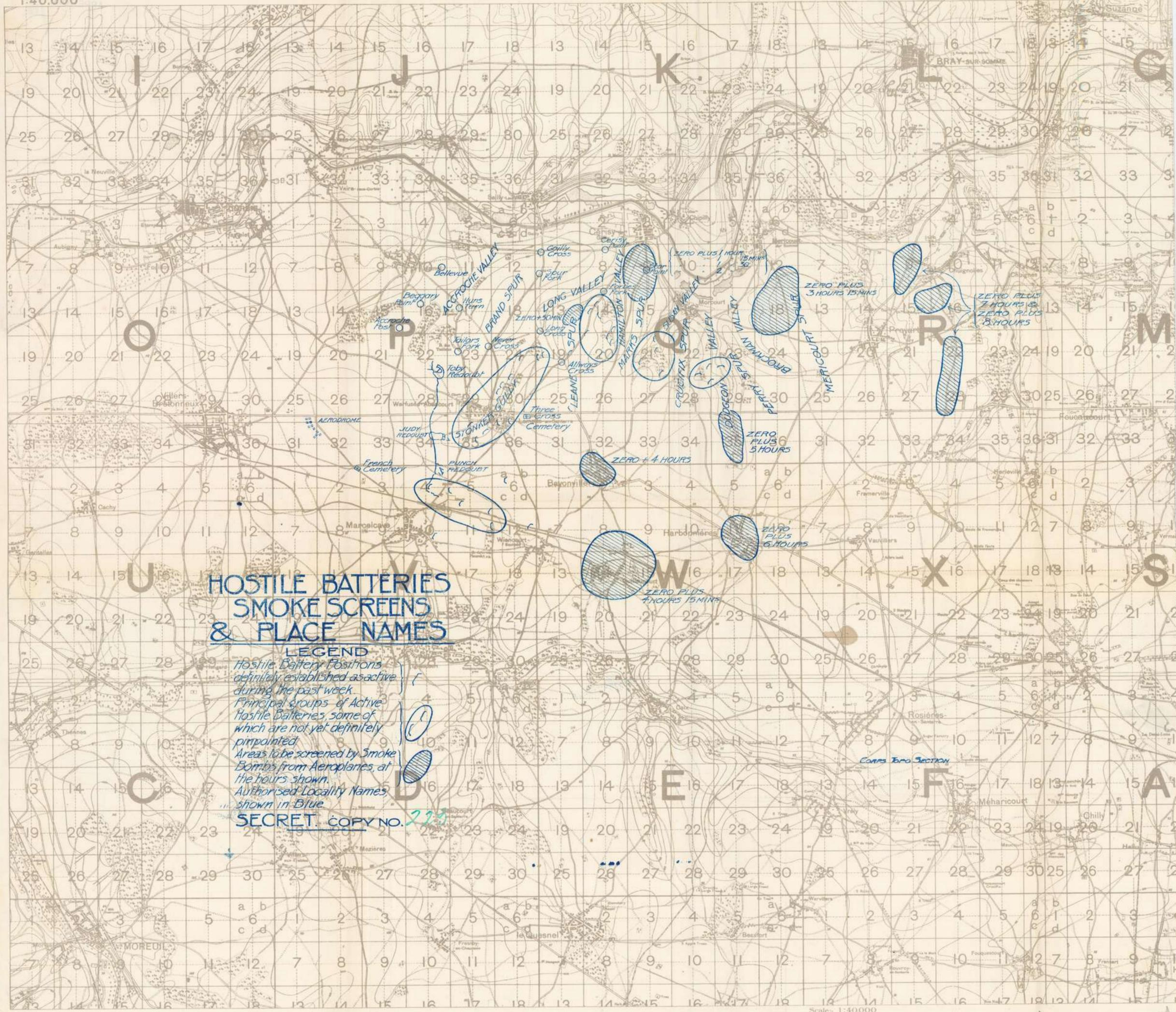
APPENDIX 16
ABANCOURT



LEGEND	WIRE	WIRE	WIRE	WIRE	WIRE	WIRE	WIRE	WIRE	WIRE
LEGEND	WIRE	WIRE	WIRE	WIRE	WIRE	WIRE	WIRE	WIRE	WIRE
LEGEND	WIRE	WIRE	WIRE	WIRE	WIRE	WIRE	WIRE	WIRE	WIRE
LEGEND	WIRE	WIRE	WIRE	WIRE	WIRE	WIRE	WIRE	WIRE	WIRE
LEGEND	WIRE	WIRE	WIRE	WIRE	WIRE	WIRE	WIRE	WIRE	WIRE
LEGEND	WIRE	WIRE	WIRE	WIRE	WIRE	WIRE	WIRE	WIRE	WIRE
LEGEND	WIRE	WIRE	WIRE	WIRE	WIRE	WIRE	WIRE	WIRE	WIRE
LEGEND	WIRE	WIRE	WIRE	WIRE	WIRE	WIRE	WIRE	WIRE	WIRE
LEGEND	WIRE	WIRE	WIRE	WIRE	WIRE	WIRE	WIRE	WIRE	WIRE
LEGEND	WIRE	WIRE	WIRE	WIRE	WIRE	WIRE	WIRE	WIRE	WIRE

HARBONNIERES

1:40,000




**HOSTILE BATTERIES
SMOKE SCREENS
& PLACE NAMES**

LEGEND
Hostile Battery Positions definitely established as active during the past week
Principal groups of Active Hostile Batteries, some of which are not yet definitely pinpointed
Areas to be screened by Smoke Bombs from Aeroplanes, at the hours shown
Authorised Locality Names shown in Blue

SECRET. COPY NO. 225

Comes From Section

Scale: 1:40,000



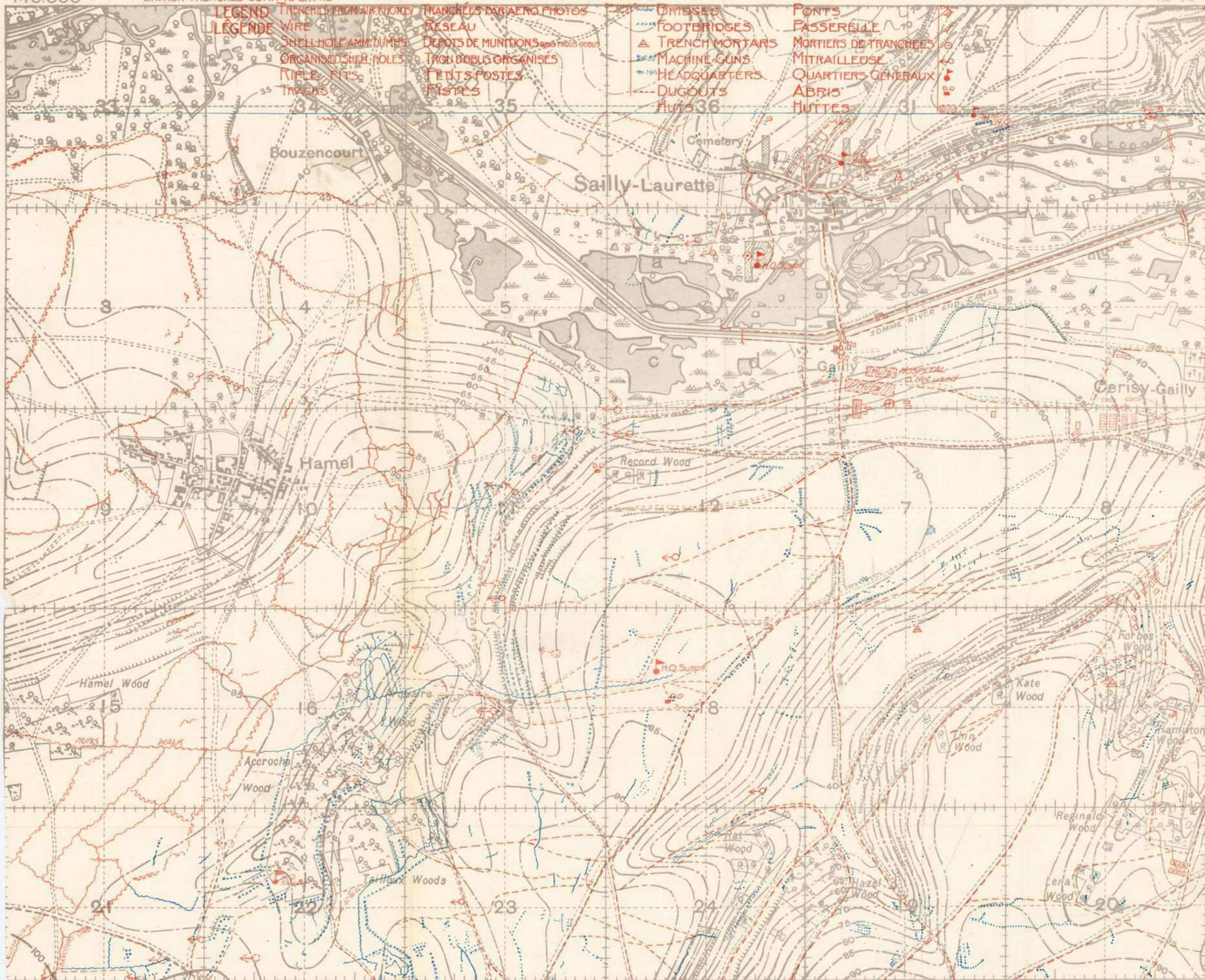
1:10,000

BRITISH TRENCHES CORR TO 29.7.18

BOUZENCOURT

ENEMY TRENCHES CORR TO 1-8-18

of 62° N E
62° S E



LEGEND

TRENCHES FROM AIR PHOTOS
RESEAU
SHELL HOLE AMM DUMPS
ORGANISED SHELL HOLES
RIFLE FIRTS
TRACKS

TRANCHÉES PAR AÉRO PHOTOS
RESEAU
DEPOTS DE MUNITIONS
TROU BOBUS ORGANISÉS
PETITS POSTES
PISTES

BRIDGES
FOOTBRIDGES
TRENCH MORTARS
MACHINE GUNS
HEADQUARTERS
DUGOUTS
HUTS

PONTS
PASSERELLE
MORTIERS DE TRANCHÉES
MITRAILLEUSE
QUARTIERS GÉNÉRAUX
ABRIS
HUTTES

FIELD SURVEY BY R.E. (1917) 21-7-18

YARDS 1000


Scale: 1:10,000

CORPS TOPO SECTION

BOUZENCOURT

1
10000

BOUZENCOURT



Sally-Laurelle

lamb

Wood

Scale 1:10,000

1:10,000

BRITISH TRENCHES CORR TO 29.7.18

BOUZENCOURT

ENEMY TRENCHES CORR TO 1-8-18

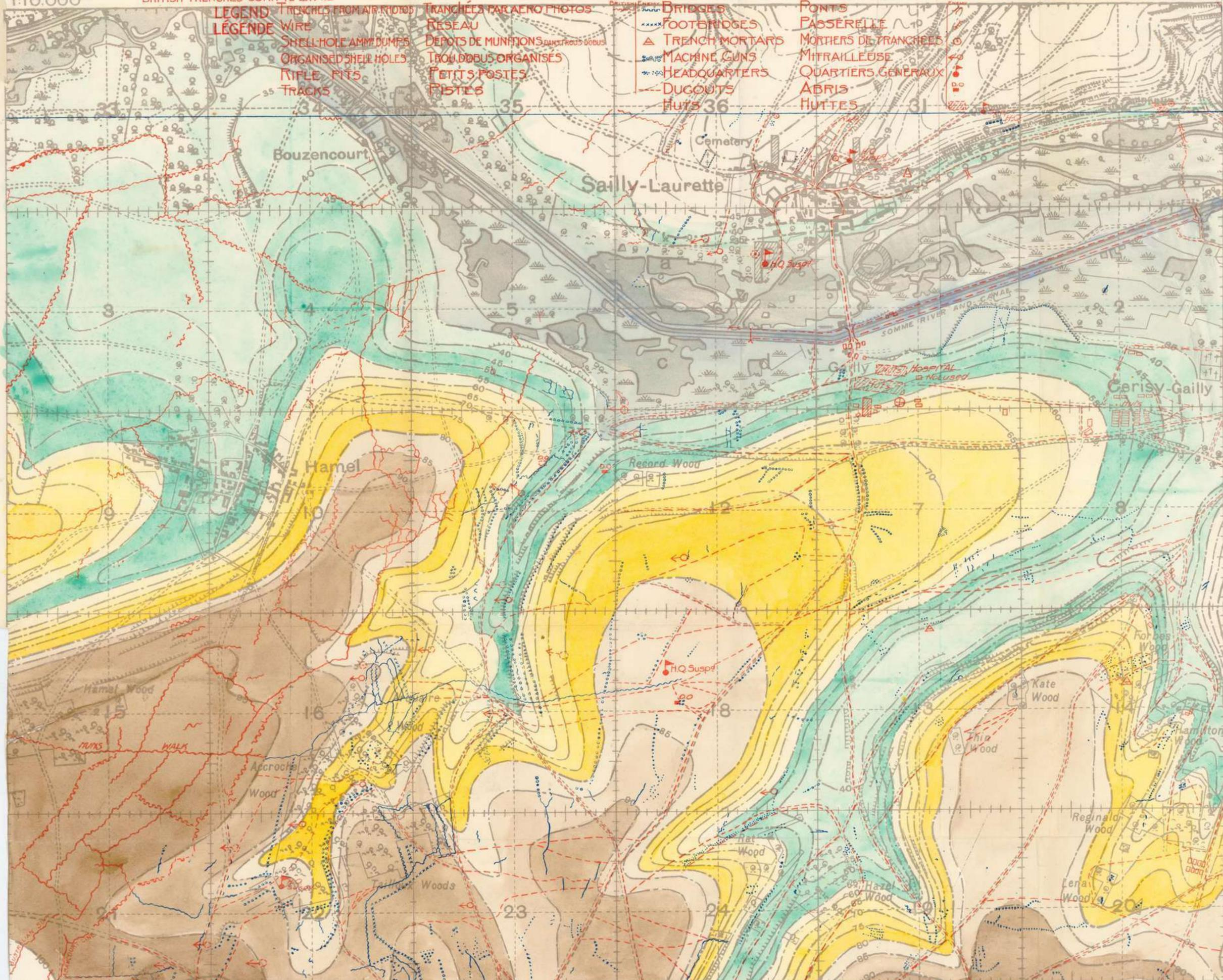
LEGEND

TRENCHES FROM AIR PHOTOS
 WIRE
 SHELL HOLE AMM DUMPS
 ORGANISED SHELL HOLES
 RIFLE FIRTS
 TRACKS

TRANCHÉES PAR AÉRO PHOTOS
 RESEAU
 DEPOTS DE MUNITION S DANS TROUS DOBUS
 TROUS DOBUS ORGANISES
 PETITS POSTES
 PISTES

BRIDGES
 FOOTBRIDGES
 TRENCH MORTARS
 MACHINE GUNS
 HEADQUARTERS
 DUGOUTS
 HUTS

PONTS
 PASSÉRELLE
 MORTIERS DE TRANCHÉES
 MITRAILLEUSE
 QUARTIERS GENERAUX
 ABRIS
 HUTTES



Scale, 1:10,000

CORPS TOPO SECTION

VARDS 1000

500

0

500

1000

2000 YARDS

Bozencourt $\frac{1}{10000}$

Dinted

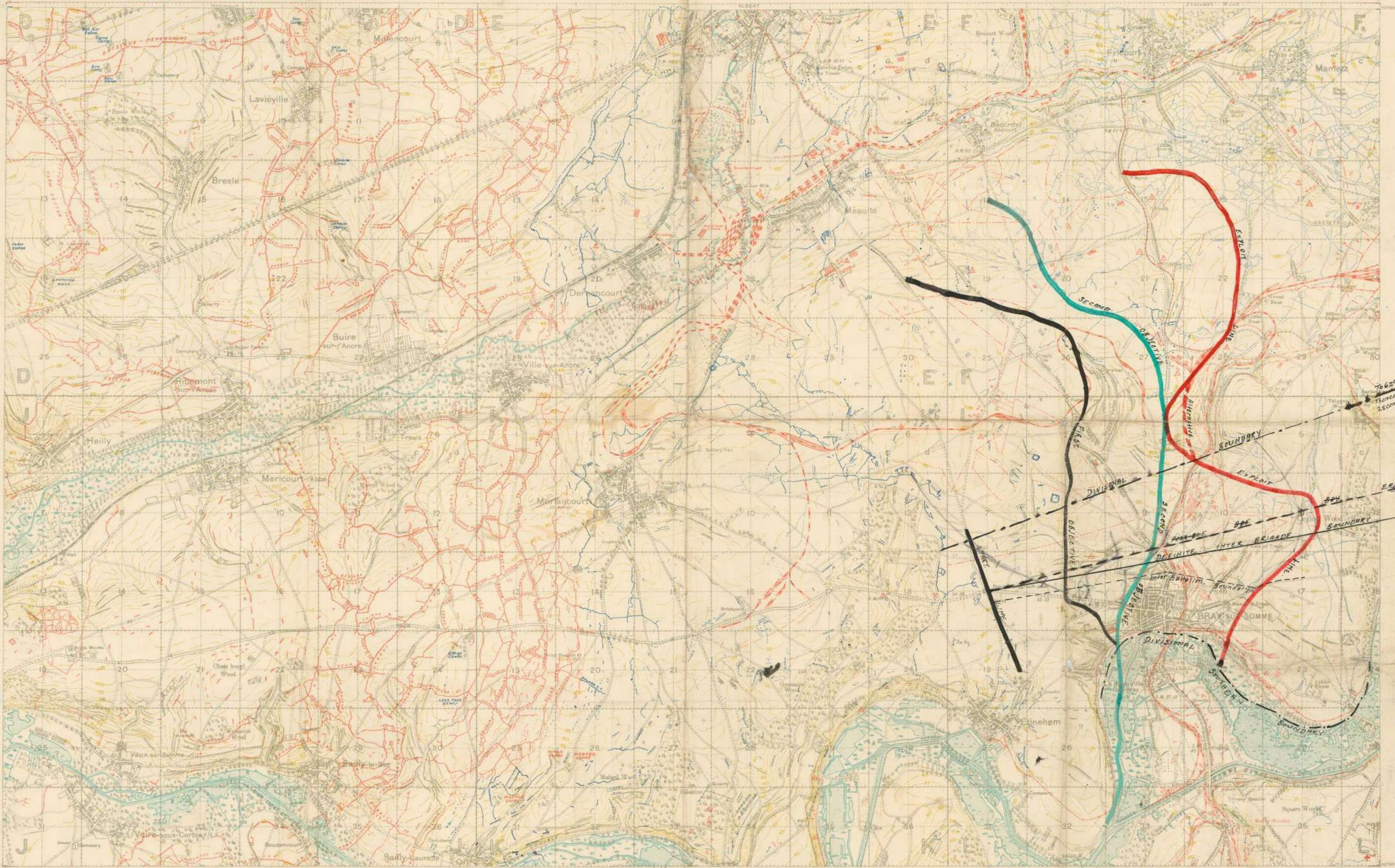
11

BOZENCOURT

APPENDIX

16

41



To 62° 22' 00" N
Thence 2900 ft
2500 ft to 2500 ft

ERROR!

APPENDIX 16

22-
620NE

157

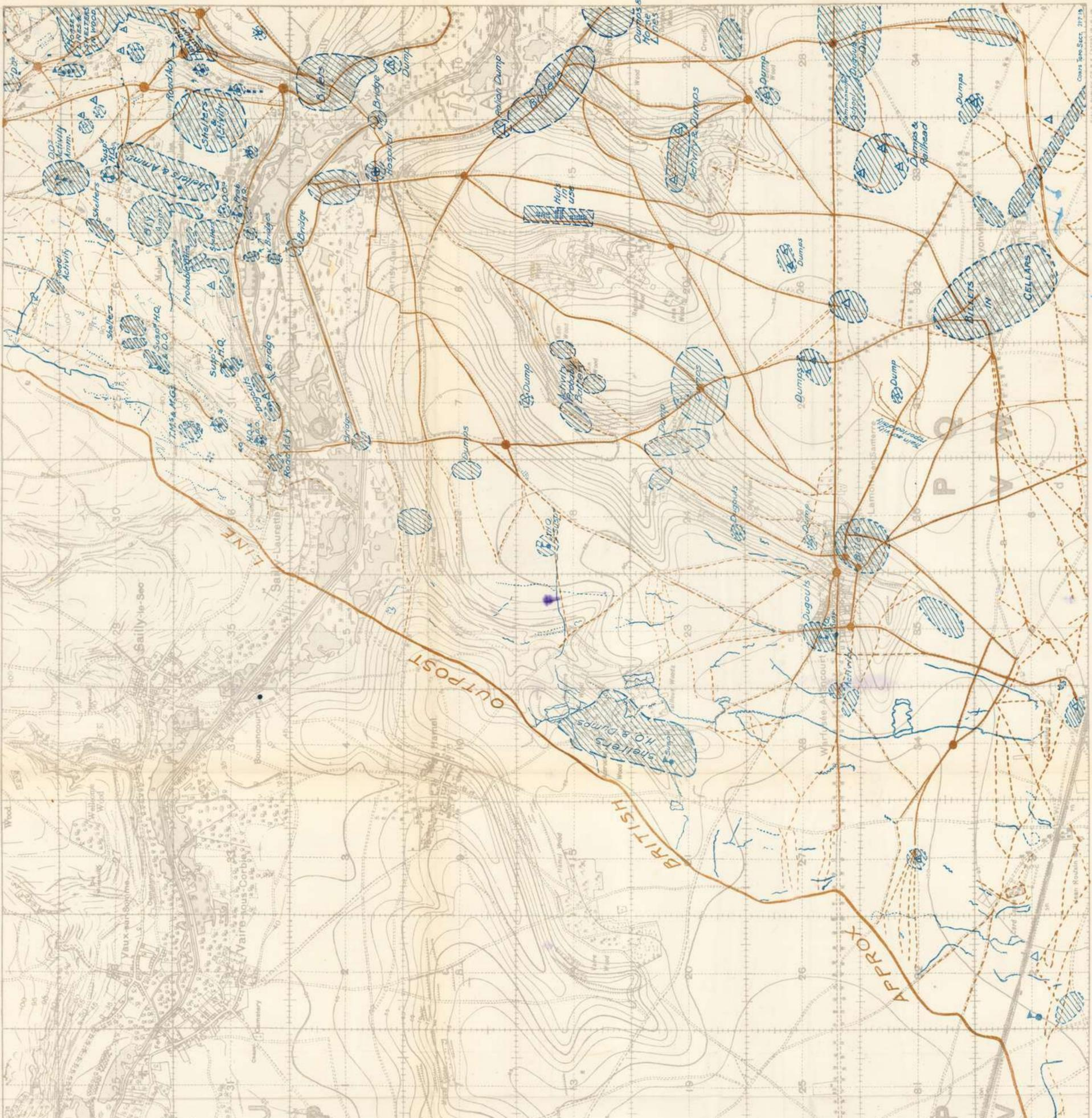
133

EDITION I.

Parts of 62°N.W. 62°N.E. 62°S.W. & 62°S.E.

BAYONVILLERS

1:20,000



ENEMY ORGANISATION

Target Map 21-7-18

Legend		Légende	
ENGLISH	FRENCH	ENGLISH	FRENCH
ROADS CHIEFLY USED (WHEELED TRAFFIC)	ROUTES PRINCIPALEMENT EMPLOYÉES (VÉHICULES)	SCREENS	ÉCRANS
TRAILS CHIEFLY USED (FOOT TRAFFIC)	CHENILS PRINCIPALEMENT EMPLOYÉS (PIÉTONS)	LAND SIGNALLING STATIONS	POSTES DE SIGNALS LUMINEUX
RAILWAYS CHIEFLY USED (HEAVY & LIGHT)	VOIES FERRÉES PRINCIPALEMENT EMPLOYÉES (LÉGÈRES & LÉGERES)	MACHINE GUN	MITRAILLEUSE
CENTRES OF ACTIVITY	CENTRES D'ACTIVITÉ	TRENCH MORTAR	MORTIER DE TRANCÉE
BILLET & HUTMENTS	CANTONNEMENTS & HÜTTEMENTS	ANTI-AIRCRAFT GUN	CANON CONTRE AVIONS
DUGOUT	ABRI SOUTERRAIN	DUMPS:	DEPOTS:
CONCRETE	BÉTONNÉ	- SUPPLY	- VIVRES
COMMAND POST	POSTE DE COMMANDEMENT	- RE-OF BIONEER	- MATERIAL DU GÉNIE
IMPORTANT POINTS ON COMMUNICATIONS	POINTS IMPORTANTS SUR LES COMMUNICATIONS	- AMMUNITION	- MUNITIONS
RIFLE PITS & OCCUPIED SHELL HOLES	PETITS POSTES ET TROUPES OCCUPÉS	OBSERVATION POST	POSTE D'OBSERVATION
		BRIDGES	PONTS
		TRENCHES USED	TRANCHÉES UTILISÉES
		NEW ROADS	VOIES NOUVELLES

Scale - 1:20,000

157

157

1:20,000

NOTE CHANGE OF COLOUR.
Enemy Trenches in Blue.
British Trenches in Red.

TRENCHES CORRECTED FROM INFORMATION
RECEIVED UP TO 7-7-18.

Sally-Laurette

FRANCE

EDITION 3 B. (Local)

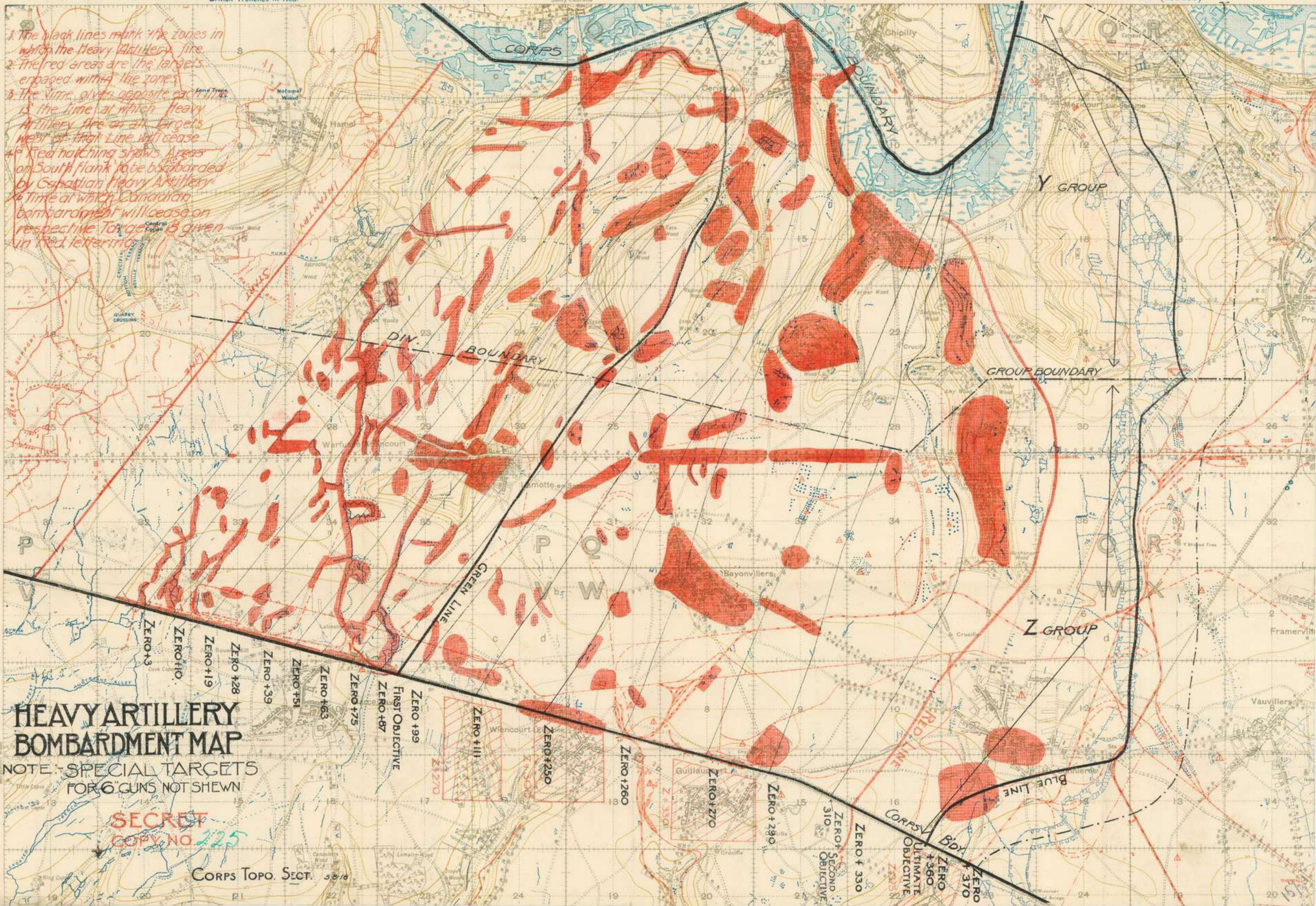
1. The black lines mark the zones in which the heavy artillery fire.

2. The red areas are the targets engaged within the zones.

3. The time given opposite each target is the time at which heavy artillery fire on all targets west of that line will cease.

4. Red hatching shows areas on South flank to be bombarded by Canadian Heavy Artillery.

5. Time at which Canadian bombardment will cease on respective targets is given in red lettering.



HEAVY ARTILLERY BOMBARDMENT MAP
NOTE: SPECIAL TARGETS FOR 6" GUNS NOT SHOWN

SECRET
COPY NO. 225

CORPS TOPO. SECT. 58/18

APPENDIX

16

Heavy
Artillery

EBVISE

EBVISE

157

157

Barrage Maps for attacks
on 8th August

Green Line 1st Objective.
Red Line 2nd "
Blue Line 3rd "

135

1:20,000

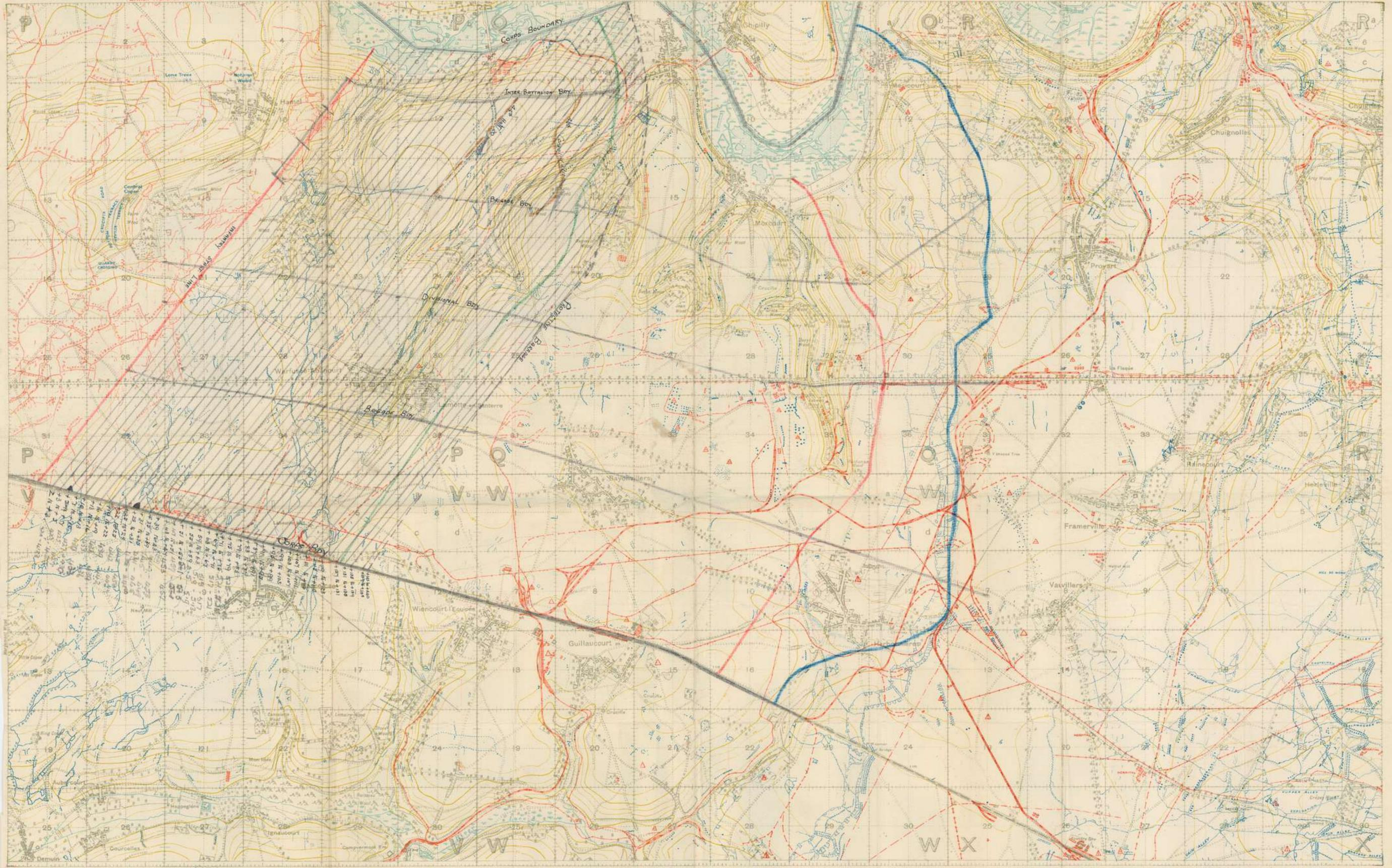
NOTE CHANGE OF COLOUR.
Enemy Trenches in Blue.
British Trenches in Red.

TRENCHES CORRECTED FROM INFORMATION
RECEIVED UP TO 31-7-18

FRANCE

EDITION 3 C. (Local)

SHEET 62^D S.E.



REFERENCE Any trench apparently organ- ized for fire Enemy Trenches Other Trenches (Important ones are shown by thick line. Old or disused by dotted line) British Trenches Wire Entanglement or Other Obstacle Enemy's Tracks	Buried Pipeline or Cable Supply Cumps Ammunition Earthworks Dug-outs Huts Works reinforced by concrete	Gun Emplacements Machine Gun Trip Mine A-A Gun Mine Observation Posts Listening Posts Mine Craters Fortified Organized Shell Holes	Hedge, Fence or Ditch Ditch with Permanent Water Conspicuous Points (Position of post is centre of circle. Dot shows that post is trigonometrically fixed). Houses B.S. S.S. Shrine	Railways Normal Gauge, Double Light Trench Railways Metre Gauge Railways or 40cm Temporary	Scale 1:20,000 METRES 0 500 1000 2000 3000 4000 5000 YARDS 0 500 1000 2000 3000 4000 5000
	CONTOUR INTERVAL 5 METRES. ALL HEIGHTS IN METRES		NOTE—The fact that a station is not represented on the map does not necessarily mean that there is none there. It is often impossible to dis- tinguish stations or to identify their character. It may be assumed that there are stations on lines of all line trenches (shown by 2002 line).		

APPENDIX

16

SHEET 62 D SE
Edition. 3c (final)

BARRAGE

157

157
1:40,000

57	57
58	57
58	58
59	58

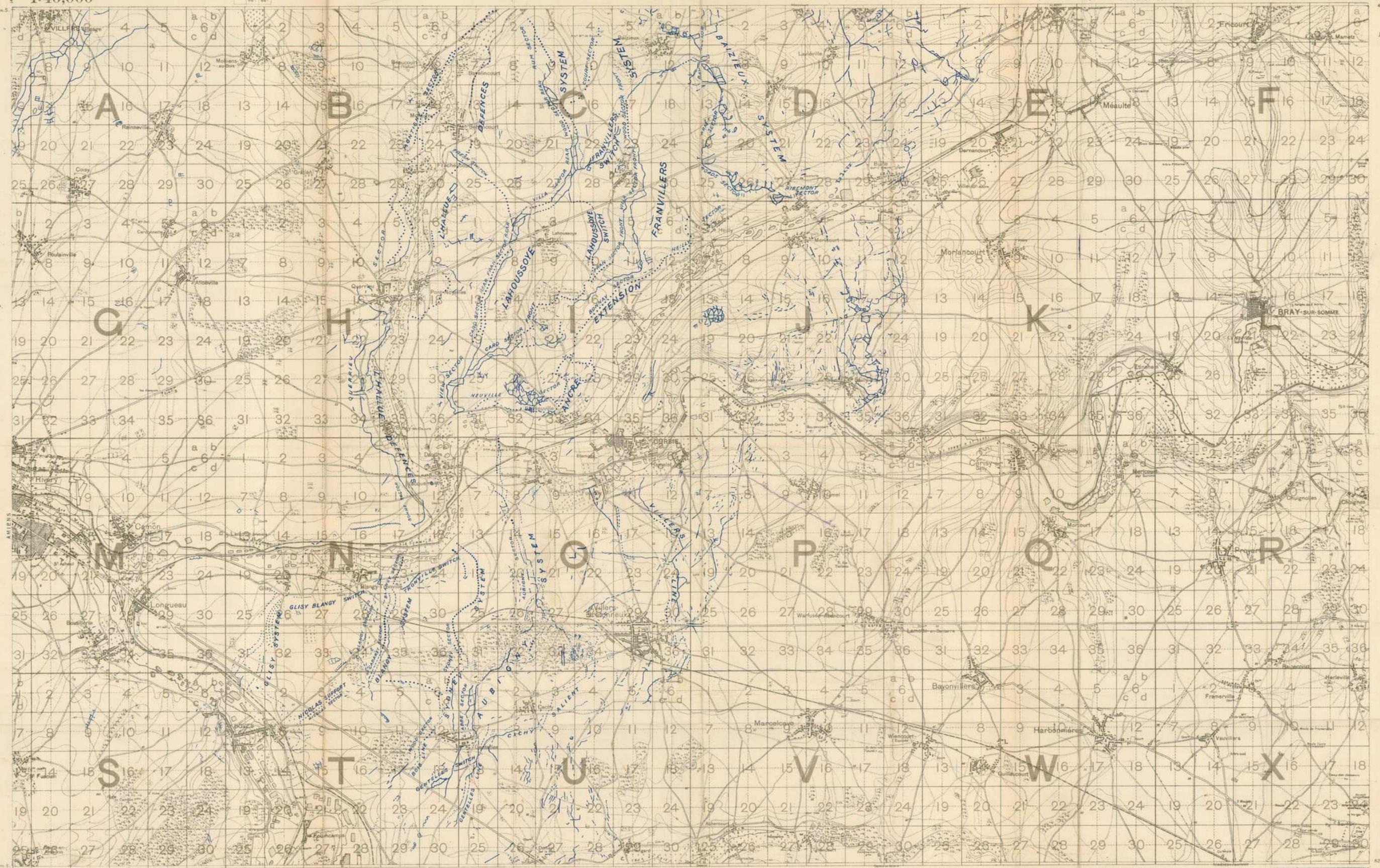
No 23
134 691

FRANCE

B. (Local) FIRST EDITION

SHEET 62^D

136



Definitive Survey, (D.B.) **BRITISH TRENCHES FROM PHOTOS AVAILABLE UP TO 3-5-18**
 Trenches shown have been supplied from pace and compass surveys and other information. No photographs being available.

Meters 0 1000 2000 3000 4000 5000 6000 7000 8000 9000 10000
 Scale - 1:40,000
 Feet 0 1000 2000 3000 4000 5000 6000 7000 8000 9000 10000

ALL HEIGHTS IN METRES.

157

APPENDIX

16

Sheet 62d.

40000

9

1. I am at _____

2. I am at _____

3. I am at _____

4. Am held up by M.G. at _____

5. I need : _____
 Ammunition
 Bombs
 Rifle Grena
 Water
 Verrey Light
 Stokes She

6. Counter-attack forming up _____

7. I am in touch with _____

8. I am not in touch on Left. Right

9. Am being shelled from _____

10. I estimate my present stre

11. Hostile _____
 Battery
 Machine Gun
 Trench Mortar

Time _____ m. Name _____

Platoon _____

Company _____

Battali _____

MESSA

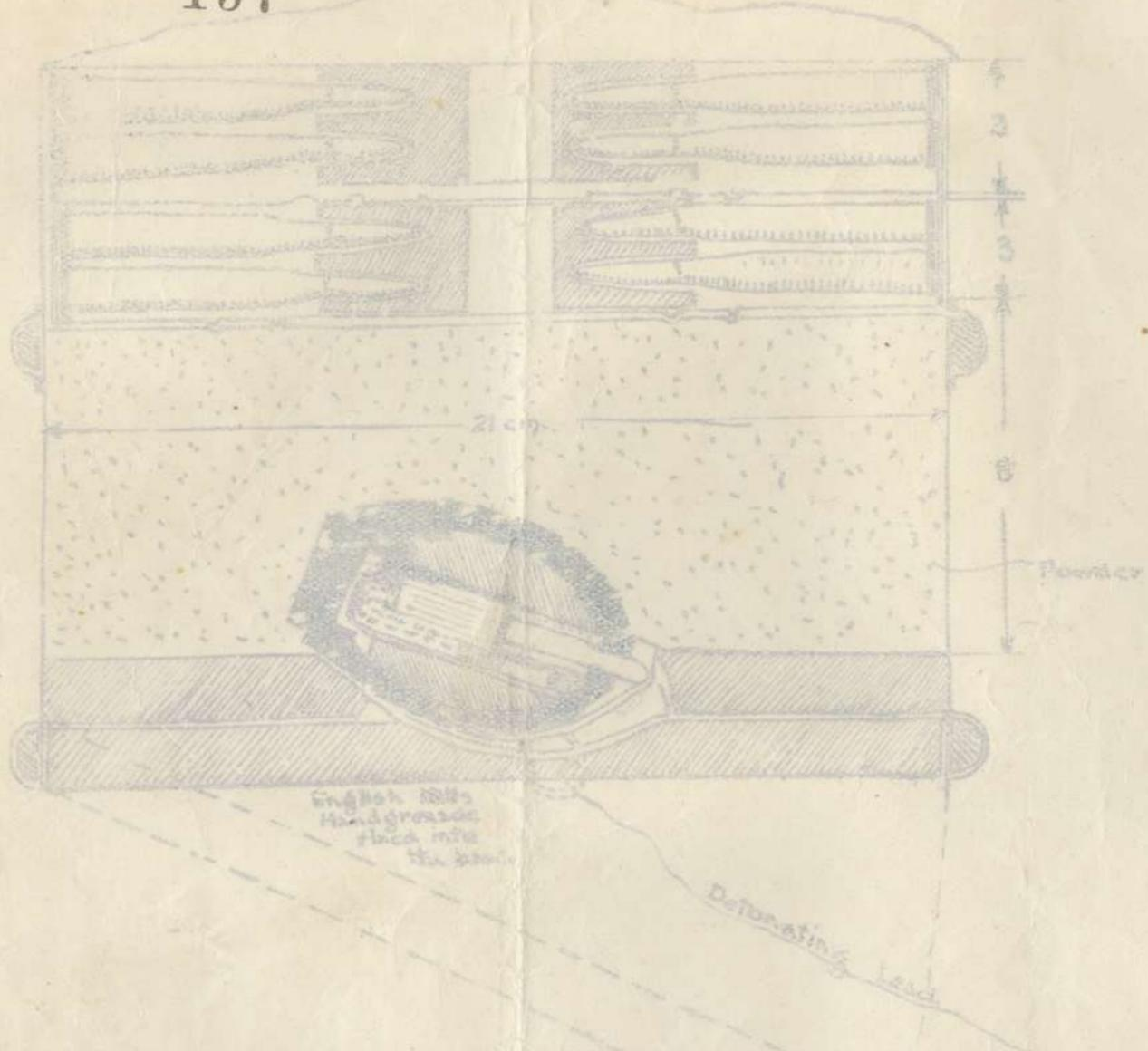
APPENDIX

157

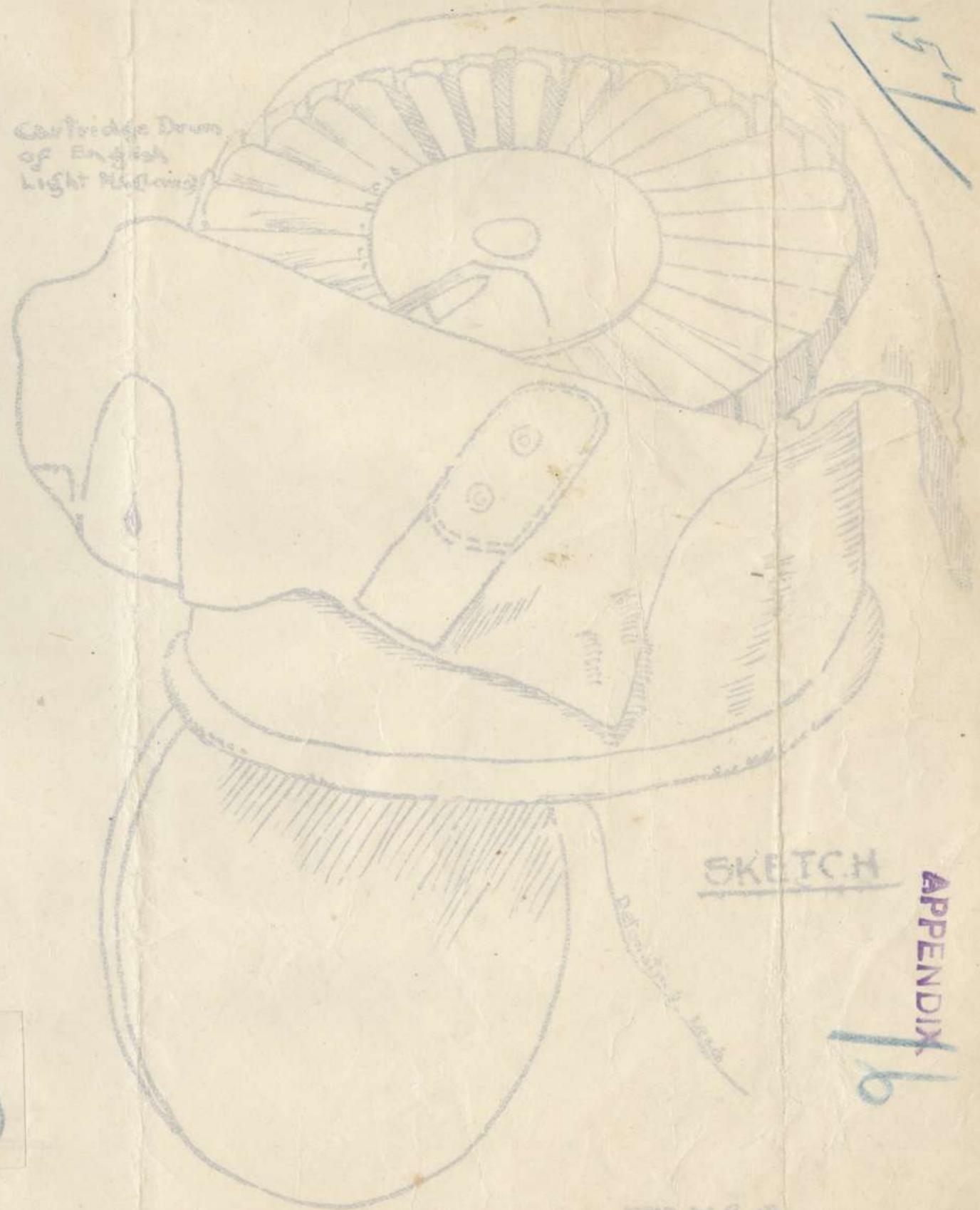
157

138

157



Cartridge Drum of English Light Rifle



GERMAN HANDGRENADE TRAP.

APPENDIX

16

10

To B.O.T.O.

1 I am at Q 13 b central 2 I have reached the limits of my objective

3 My ^{Platoon} ~~Company~~ is at Q 13 b Marked on sketch A ^{is consolidating} ~~has consolidated.~~

5 Am held up by ^{M.G.} ~~wire~~ at _____ 6 Enemy holding S. Pt _____

7 I ^{am} ~~am not~~ in touch with Right on ^{right} ~~left~~ at _____

8 Am shelled from _____ 9 Am in need of _____

10 Counter attack forming at _____ 11 Hostile ^{Baty.} ~~M.G.~~ ^{T.M.} active at _____

12 Reinforcements wanted at _____

13 Estimate my present strength at 42 rifles

14 Add any other useful information _____

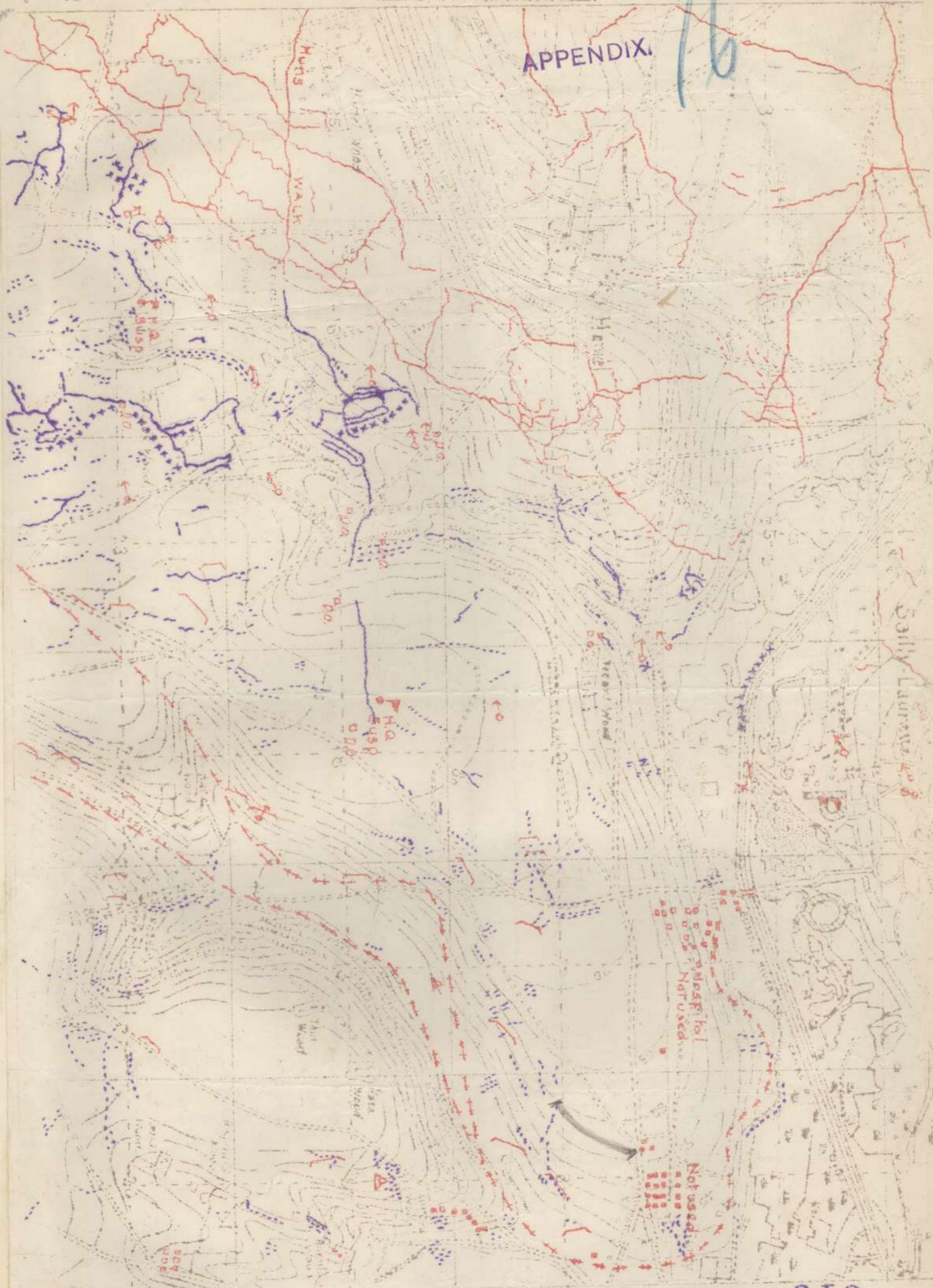
Name M. J. Anquet Platoon Nº 8 Company B

Battalion D.O. 70 Time 7.15 AM Date 8. 8. 1918.

By Runner: 7.15

140

APPENDIX 16



Corps Topo Sec.

LEGEND

P.T.O.

- Trenches
- Rifle Pits
- Wire
- Trench Mortars
- Machine Guns

British Enemy

Battery Positions

British Enemy

- Headquarters
- Dumps
- Light Railways
- Ammn Supply
- 157

- Not used
- 157

To 44th Pw AIF

1 I am at Q 8a 65.60 2 I have reached the limits of my objective

3 My ~~Platoon~~ Company is from Q 8a 65.60 to Q 8c 20.90 and A ~~is consolidating~~ is consolidating

5 Am held up by M.G. Wire and Enemy holding S. Pt

7 I ~~am~~ am in touch with C Coy 44th on right at Q 8c 20.90 + 42 met on left

8 Am shelled from Hamlet by one of our Am in need of ammunition

ammunition which is being at Q 8a 50.50. This is approximately a 6' gun

10 Counter attack forming at Q 8a 50.50 11 Hostile M.G. I.M. activities now ceased

12 Reinforcements wanted at Q 8a 50.50

13 Estimate my present strength at 10 rifles


14 Add any other useful information Dis passed through at 8.14 AM

Name S. M. M. M. Platoon 1 Company D

Battalion 44th Time 8.20 AM Date 8.8.18 1513.

142
271

10/1



APPENDIX

16

143

Lt. Rogers

Please put this packet in
my black leather case

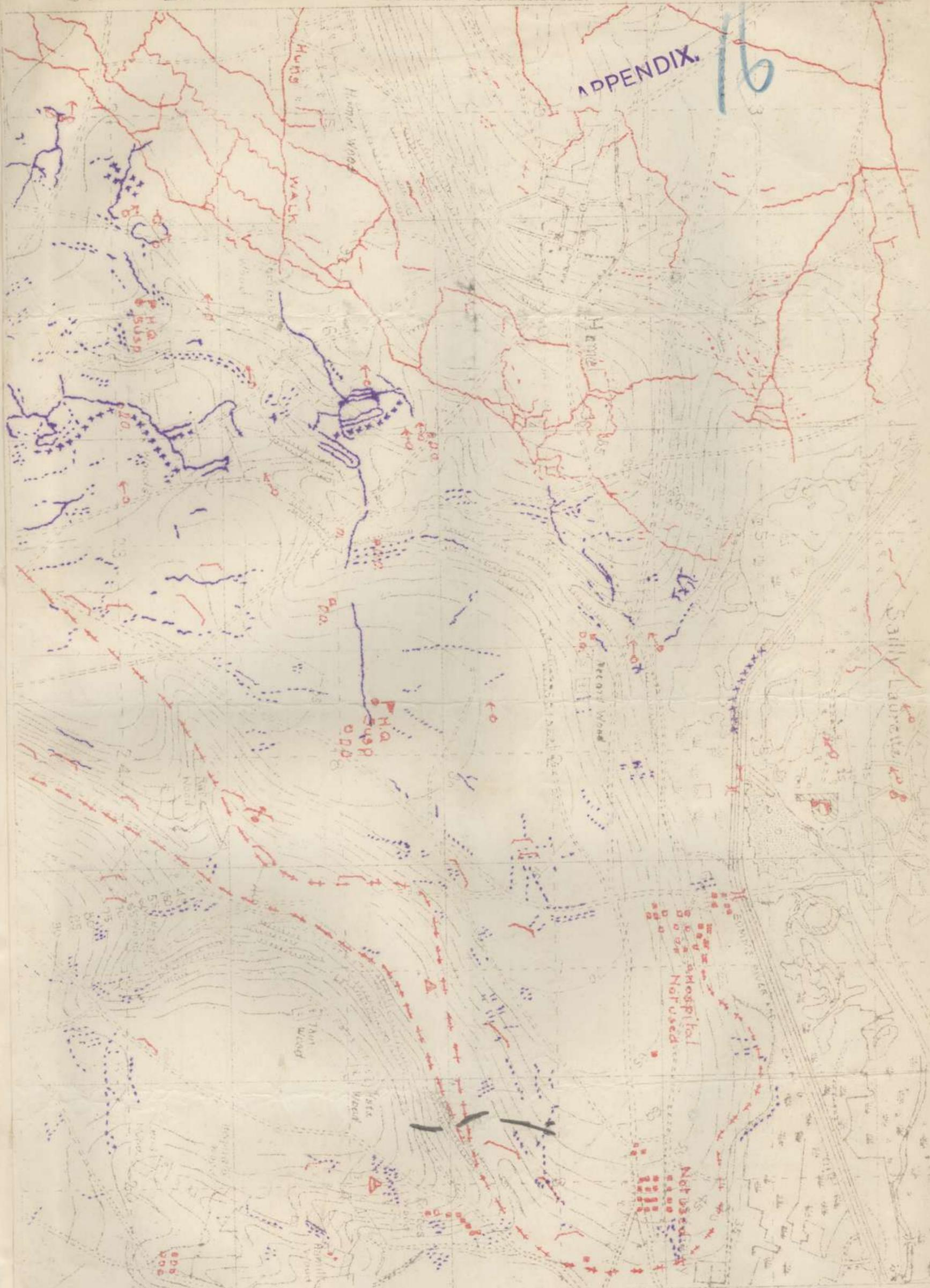
B. Kilgour Lt

MESSAGE MAP No 10

Scale 1:57,000

Information corrected to 1-8-18/44

APPENDIX 16



1st Corps Topo Sec.

LEGEND

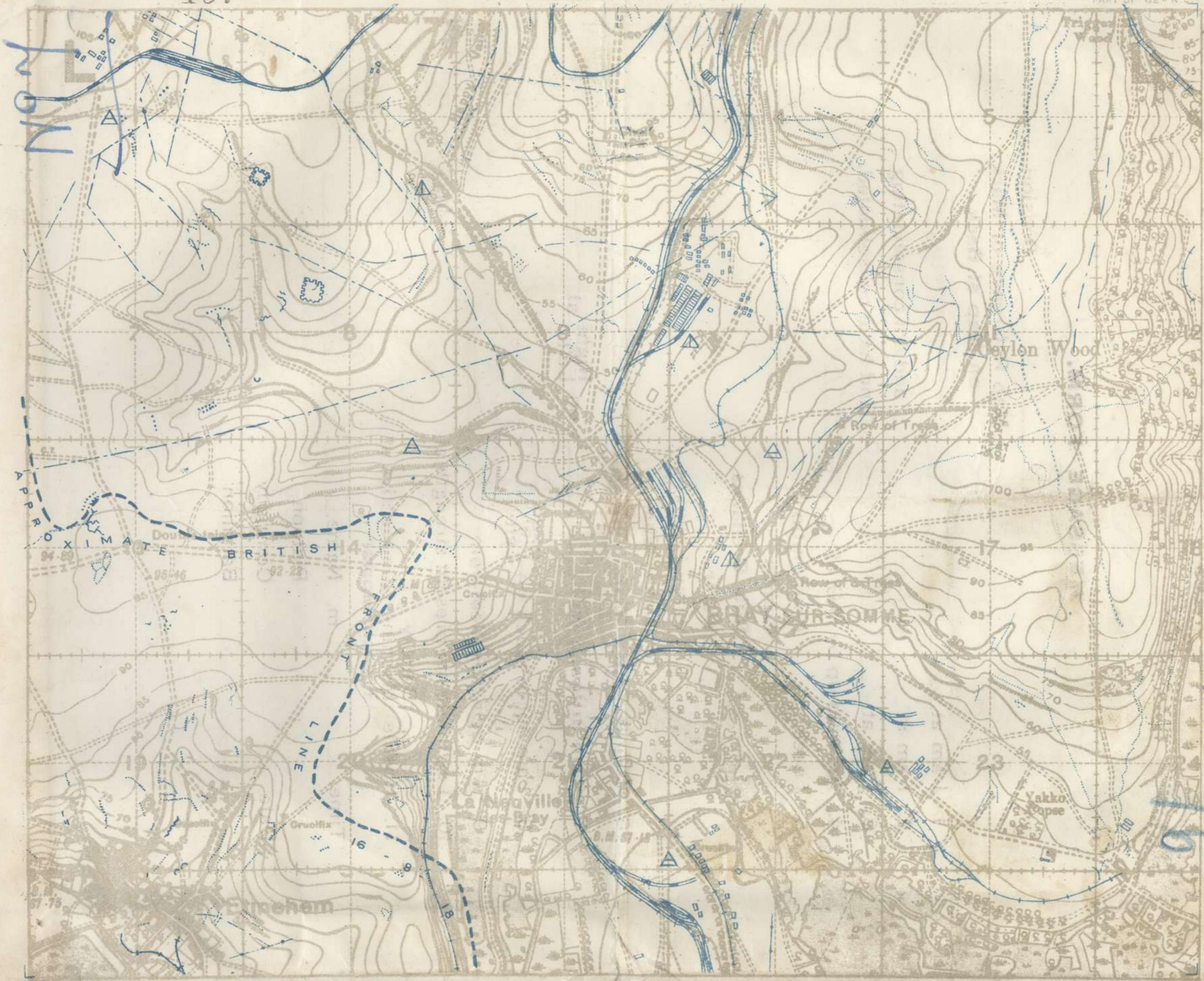
P.T.O.

- Trenches
- Rifle Pits
- Wire
- Trench Mortars
- Machine Guns

- | | |
|---------|-------|
| British | Enemy |
| | |
| | |
| | |
| | |
| | |

- | | |
|------------------------|--------------|
| Battery Positions | |
| Headquarters | |
| Dumps | Amm'n Supply |
| Light Railways site of | |
| Outments | |
| Supply | |

- | | |
|---------|-------|
| British | Enemy |
| | |
| | |
| | |
| | |



157

APPENDIX

16

145

146. 146.

151

MESSAGE FORM.

3rd

Division.

Map Reference or Mark on Map at Back.

1. I am at Right Support Coy. Objective between G. 2 d. 10.75 & G. 2 d. 40
2. I am at _____ and am consolidating.
3. I am at Coy. H.Q. G. 2 d. 40.60 and have consolidated.
4. ^{43rd} Am held up by M.G. at ~~Top of~~ Manscourt Valley.
5. I need :
 Ammunition
 Bombs
 Rifle Grenades
 Water
 Verey Lights
 Stokes Shells
6. Counter-attack forming up at _____
7. I am in touch with _____ on Right at _____
 Left
8. I am not in touch, on Right C Coy may be with 43rd, a few
Left. stragglers are with me. I am watching them
very closely. a few Fritz
9. Am being shelled from _____ seen there
10. I estimate my present strength at 55 rifles.
11. Hostile Battery active at A 270. 00. 40.
Machine Guns
Trench Mortar

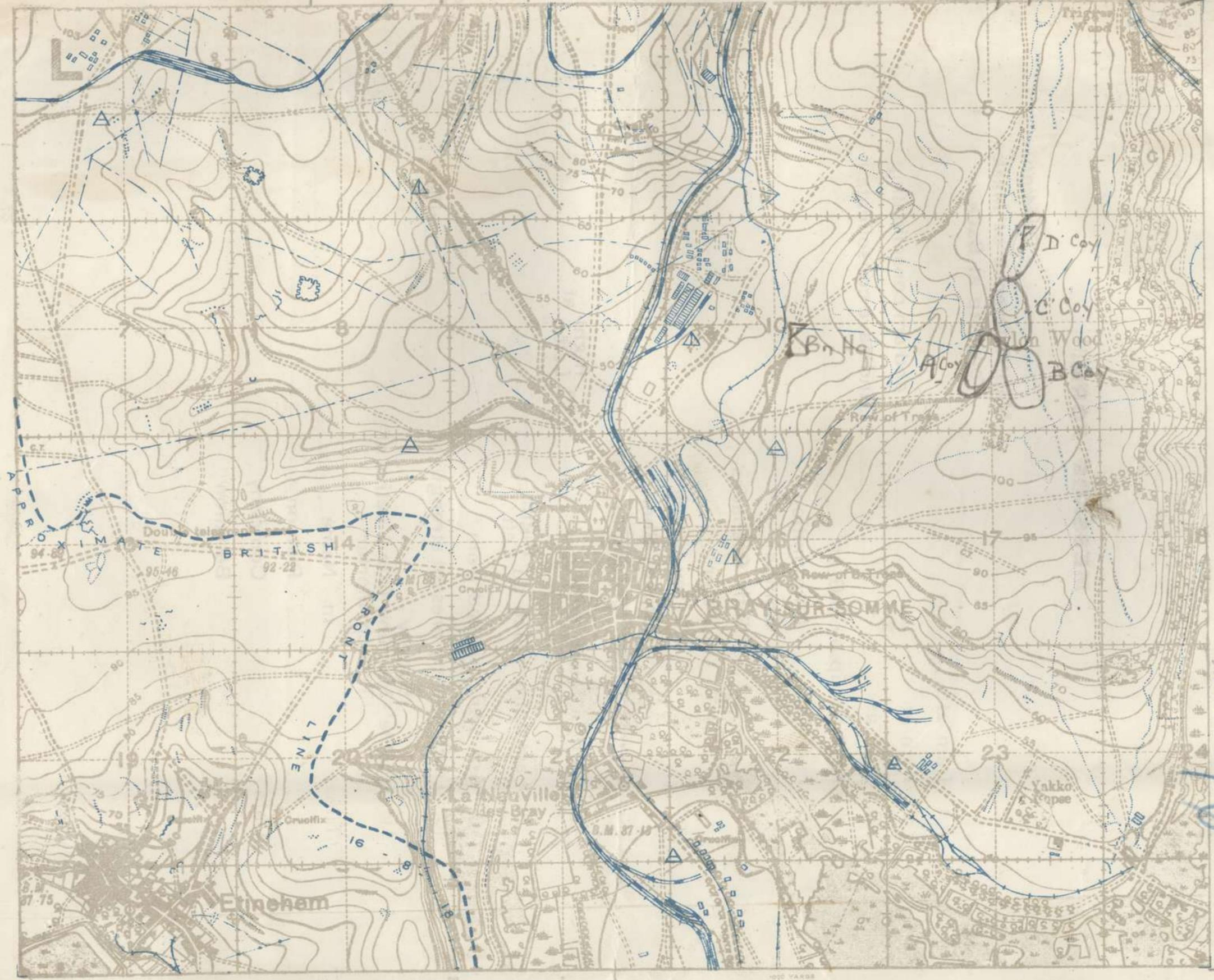
Time _____ m. Name M. Lewis
 Platoon _____
 Date 3.30 p.m. Company B
26/8/18. Battalion _____

No casualties.
 No resistance.

157 Dispositions of 44th Bn.

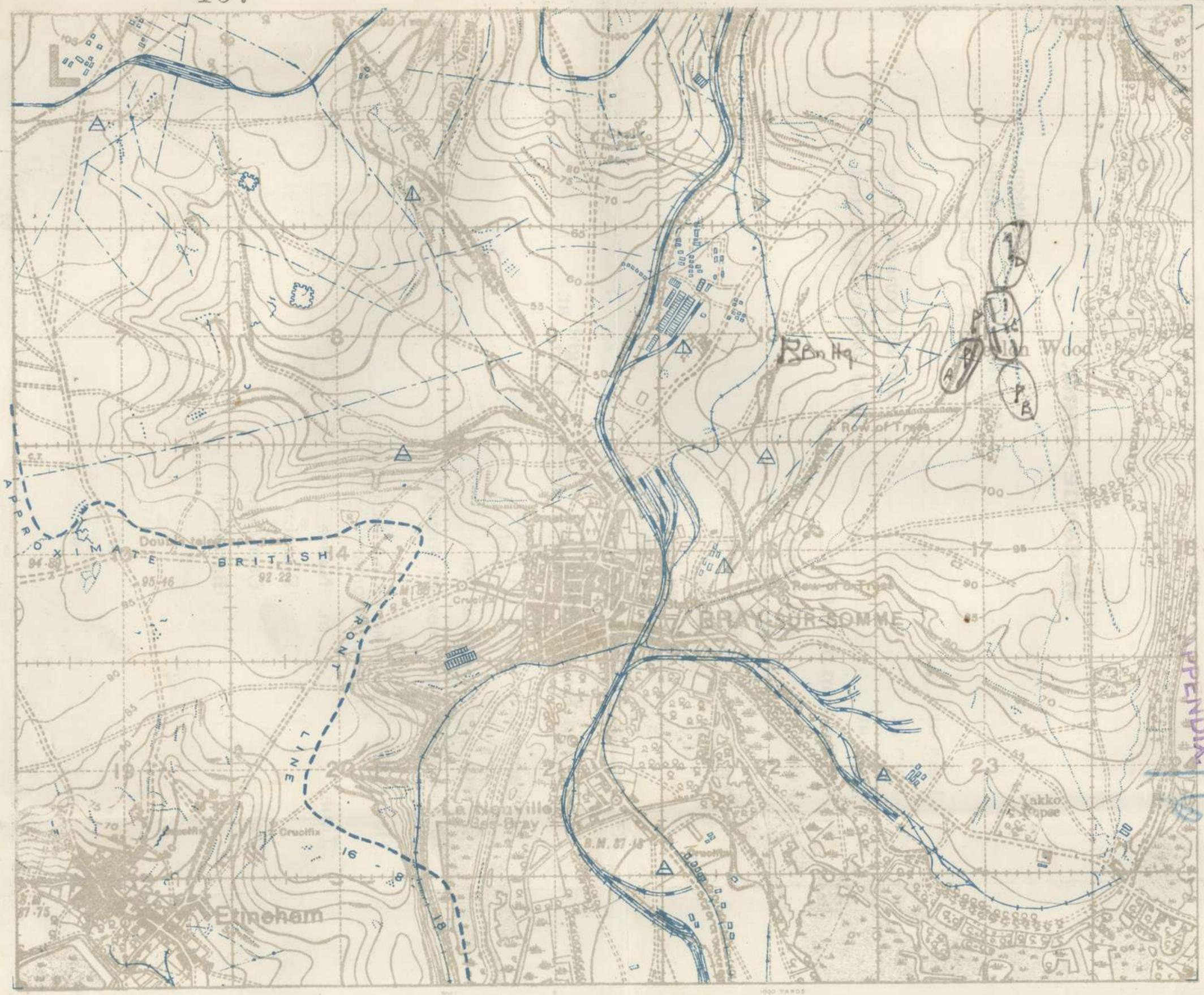
5 a.m. 25/8/18

57



APPENDIX

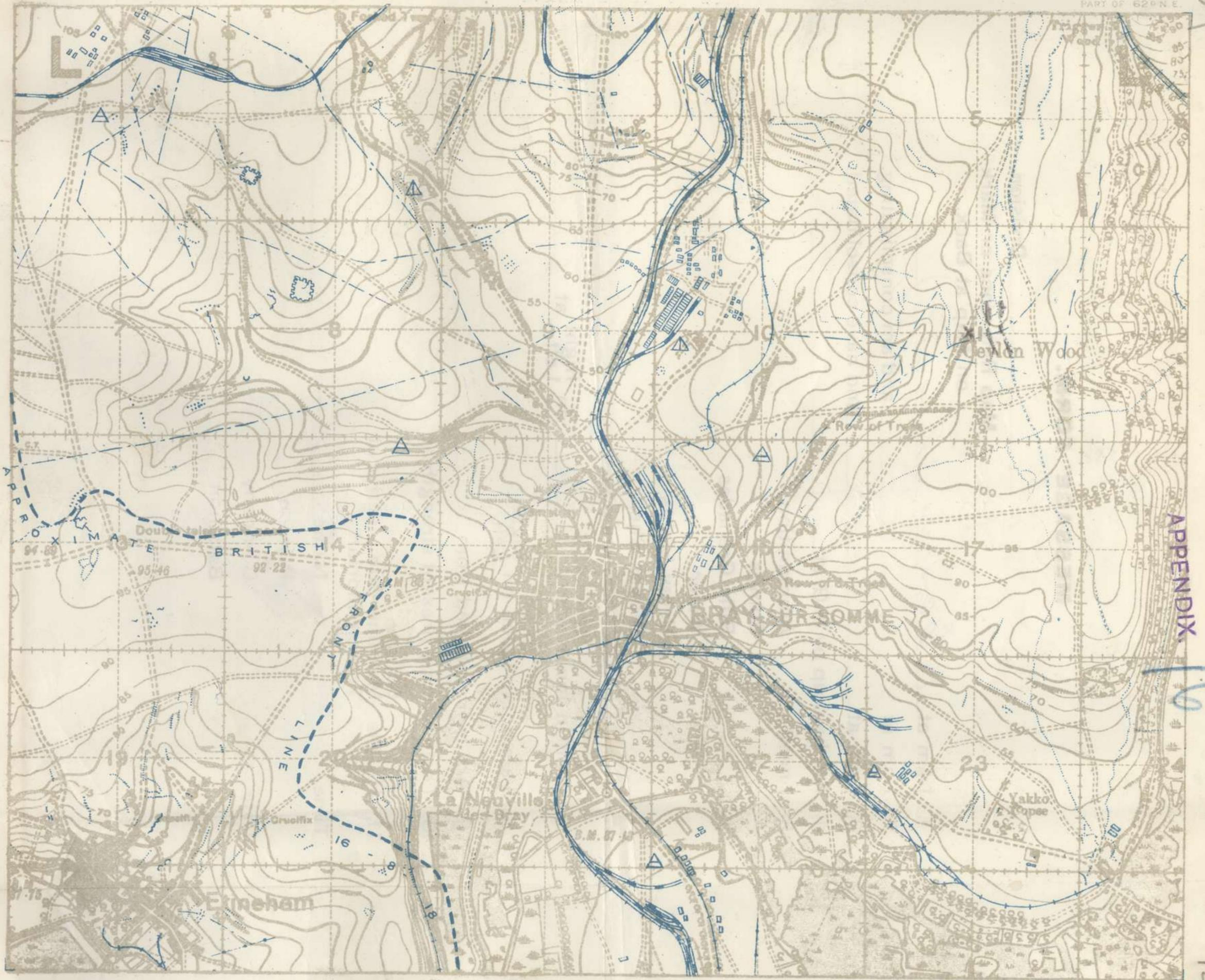
147



APPENDIX

APPENDIX

149



APPENDIX

16

SCALE 1:20,000

1000 YARDS

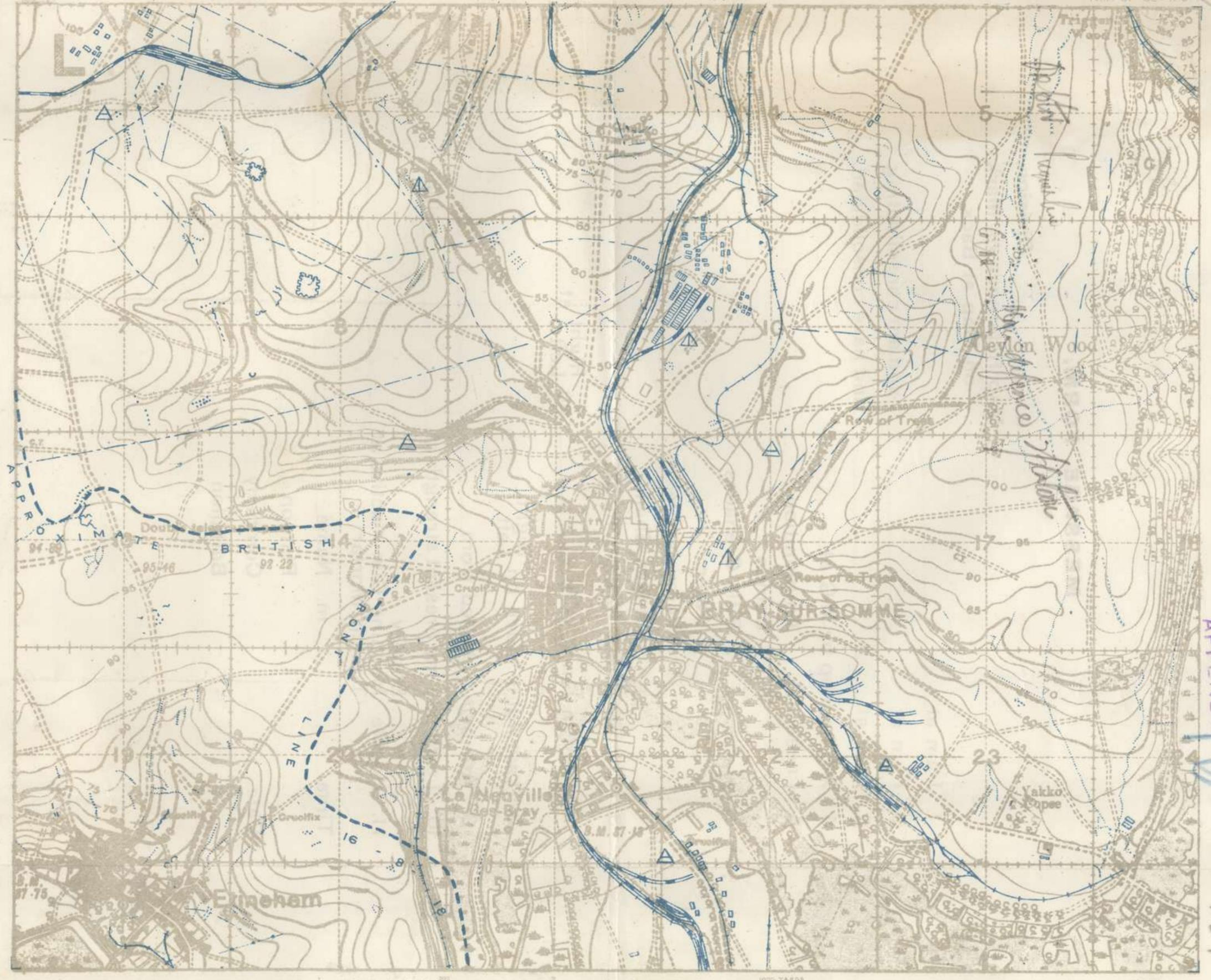
157

149

157

157

PART OF 624 N E



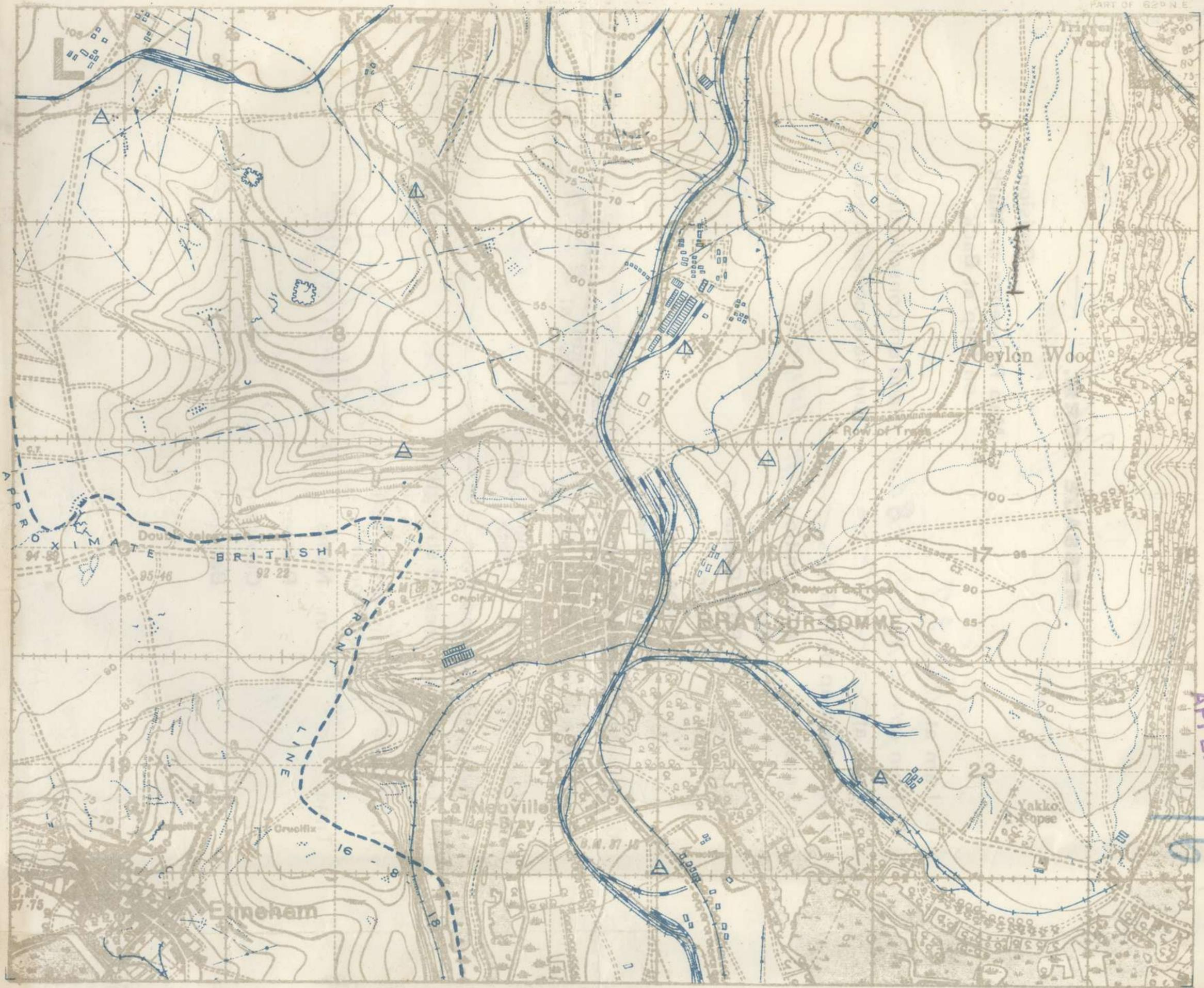
APPENDIX B

157

157

157

157



SCALE 1:20,000

157

APPENDIX 16

152

153

153

157

MESSAGE FORM.

J. J. Austin

Division.

Map Reference or Mark
on Map at Back.

- 1. I am at L 112 3.7
- 2. I am ~~at~~ from L 112 3.4 to L 8 d 40.00 and am consolidating.
- 3. I am at ~~~~~ and have consolidated.

4. Am held up by M.G. at ~~~~~

- 5. I need : Ammunition *for reserve*
- Bombs
- Rifle Grenades
- Water
- Verex Lights
- Stokes Shells

6. Counter-attack forming up at ~~~~~

7. I am in touch with 1 Co of 43rd on Right at L 8 d 40.00
Left

8. I am ~~not~~ in touch on Right with 1 Co of 44th
Left

9. Am being shelled from ~~~~~

10. I estimate my present strength at 74 rifles.

11. Hostile Battery Machine Gun active at ~~~~~
Trench Mortar

Time 5.40 a m. Name J. J. Austin

Date 25/8/18 Platoon ~~~~~

Company D

Battalion 44th Bn

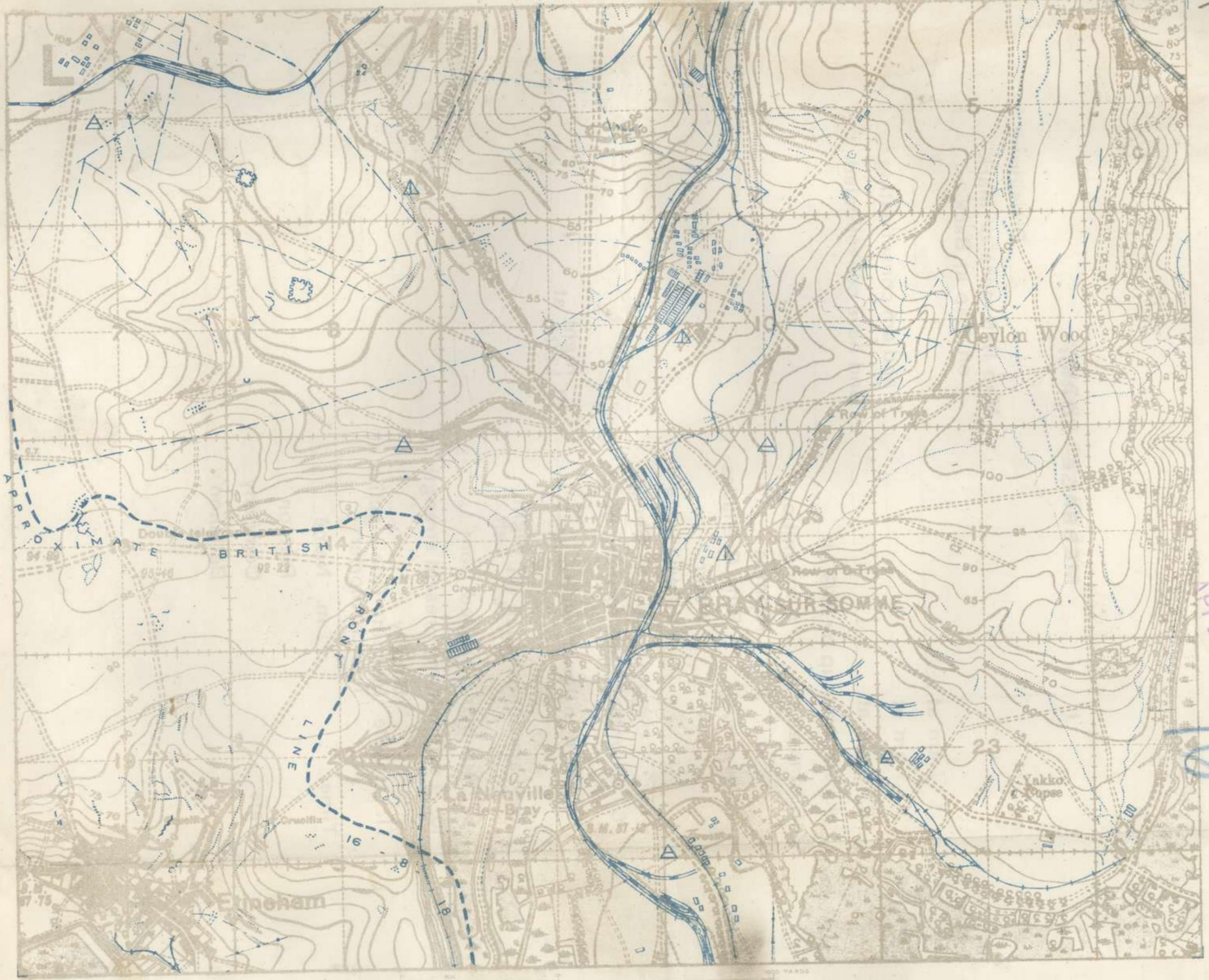
*Situation quiet
no casualties only reported
at to be present*

157

PART OF 62° N E

157

157

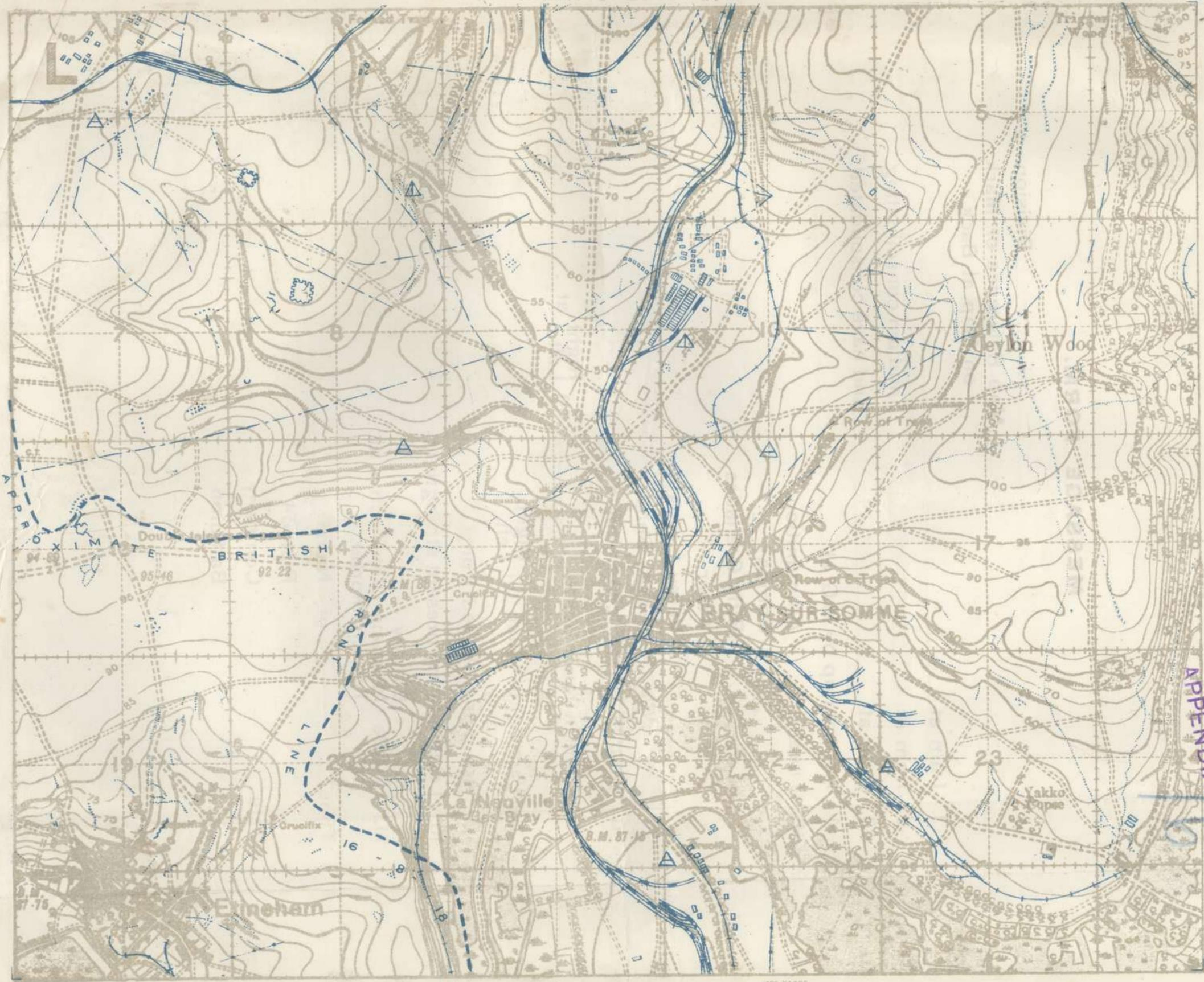


APPENDIX

154

APPENDIX

154



157

157

APPENDIX

APPENDIX

155

155



1:20,000 TRENCHES CORRECTED FROM INFORMATION RECEIVED UP TO 24-6-18.

EDITION 2

Parts of 62° N.E. 62° S.E.



Scale - 1:20,000

NOTE CHANGE OF COLOUR.
British trenches in red.
Enemy trenches in blue.

157

NO 19P

HOSTILE BATTERY POSITIONS

30-6-18

BECOURT

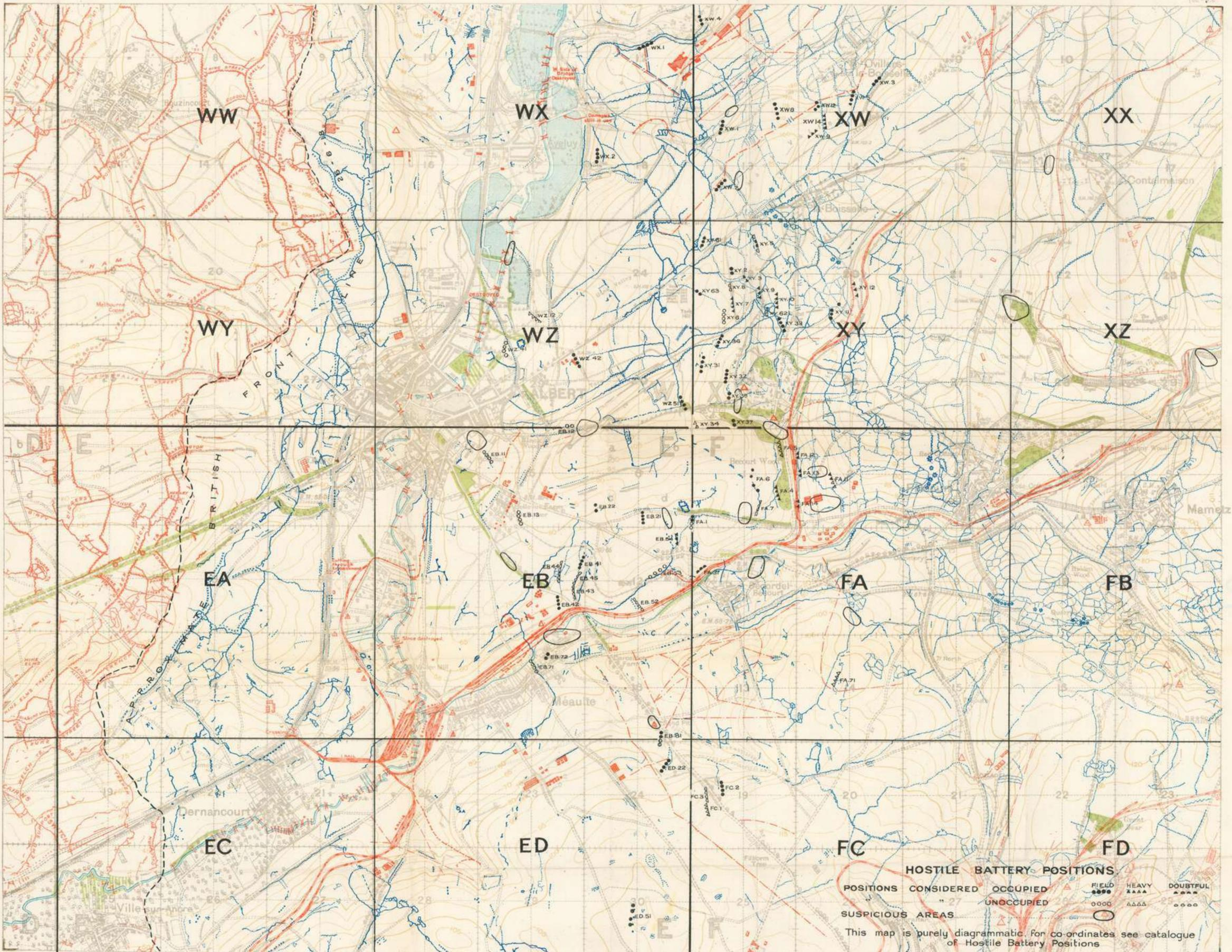
159

EDITION 2.

1:20,000

TRENCHES CORRECTED FROM INFORMATION
RECEIVED UP TO 24-6-18

Part of 15751
15754



Scale - 1:20,000

